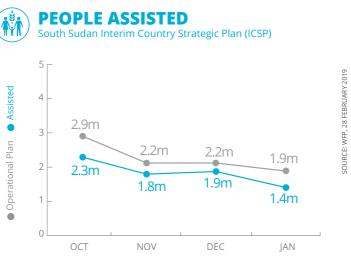
0

SAVING LIVES **CHANGING** LIVES

South Sudan



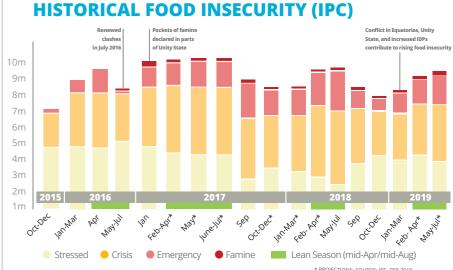
OPERATIONAL PROFILE By activity By gender **7%** General Food Distributions 9% Blanket Supplementary Feeding Programme 14% Targeted Supplementary Feeding Program

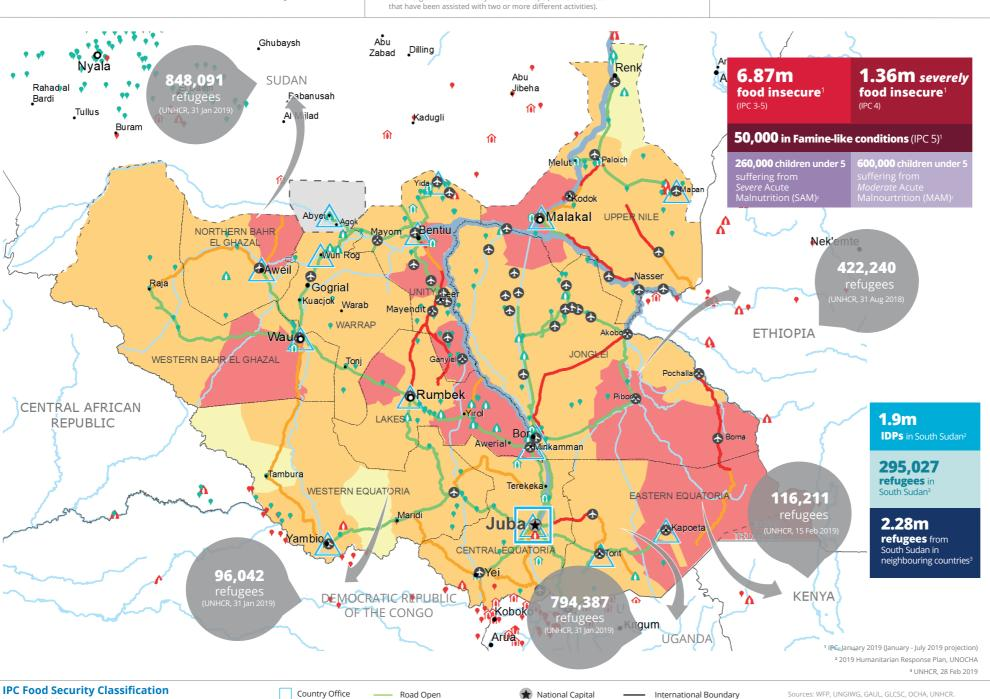
Percentages of activities may include overlaps (i.e. beneficiaries

5 **FUNDING** South Sudan Interim Country Strategic Plan (ICSP)

March - August 2019 **Net funding requirement** US\$ 208.9m

2019 LEVEL 3 RESPONSE REQUIREMENTS: US\$959.9m





National Capital

Intermediate Town

Major Town

Small Town

Refugee Center

Refugee Location

International Boundary

---- Undetermined Boundary

State Boundary

Province Boundary

- - - Abyei Region

— Road Open

Closed Road

IDP Location

↑ Refugee Camp

UNHAS Connection

Road with Restricted Access

Sub Office

/\ Field Office

1DP Camp

1 IDP Center

Refugee Camp

Emergency (Phase 4)

Famine (Phase 5)

Stressed (Phase 2)

Crisis (Phase 3)

WFP-LED AND SUPPORTED CLUSTERS

(Food Security and Livelihoods Cluster **Number of Partners**

Received: US\$549.1m Requirements:US\$727.6m

Logistics Cluster

Number of Organisations supported



68 (January)



Number of Partners equirements:US\$183.4m (January)

SOURCES: OCHA FTS, CLUSTERS, 28 FEBRUARY 2019

▼ UN Humanitarian Air Service (UNHAS)



WFP LEVEL 3 EMERGENCY SINCE 23 DECEMBER 2013

IASC LEVEL 3 EMERGENCY SINCE 1 JULY 2015

www.wfp.org/countries/south-sudan



Sources: WFP, UNGIWG, GAUL, GLCSC, OCHA, UNHCR.

Sources: WFP, UNGIWG, GAUL, GLCSC, OCHA, UNHCR. Access Constraints Map, January 2019. The designations employed and the presentation of materia in the map(s) do not imply the expression of any opinion on the part of WFP concerning the legal or constitutional status of any country, territory, city or sea, or concerning the delimitation of its frontiers or boundaries.

© World Food Programme 2019.

2A South Sudan Interim Country Strategic Plan http://documents.wfp.org/stellent/groups/public/documents/ep/WFP284303.pdf

Produced by the WFP Operations Centre (OPSCEN) jointly with Country Office and Regional Bureau Nairobi. This dashboard is based on best available information at the time of production. Future updates may vary as new information