∞

SAVING LIVES **CHANGING** LIVES

Percentage of food

insecure households (October 2017)

15% - 30%

30% - 45%

45% - 55%

Sub Office

/ Field Office

1 Warehouse

Refugee Camp

Waterway Supply Route

---- UNHAS Route

UNHAS Connection

Border Crossing Point

Major Town

Small Town

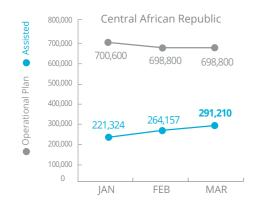
Intermediate Town

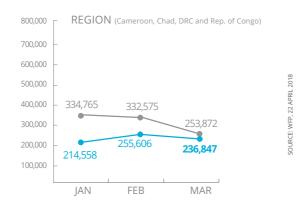
Province Boundary

Surface Waterbody

Central African Republic

PEOPLE ASSISTED Regional Emergency Operation 200799







May – October 2018

US\$50.5m Net funding requirement

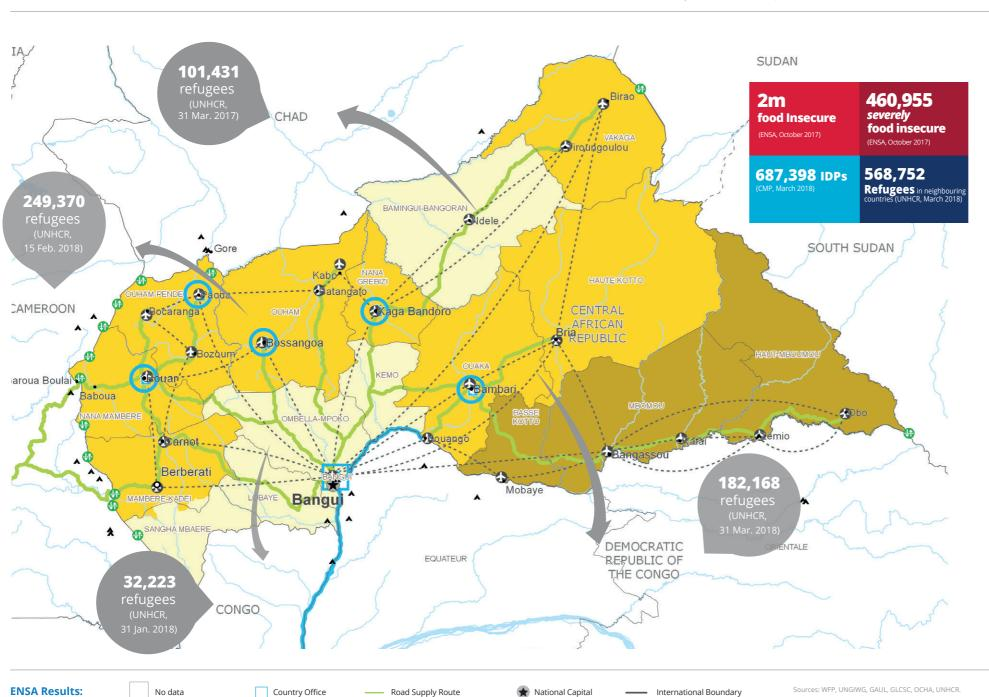


2018 operations 39% funded

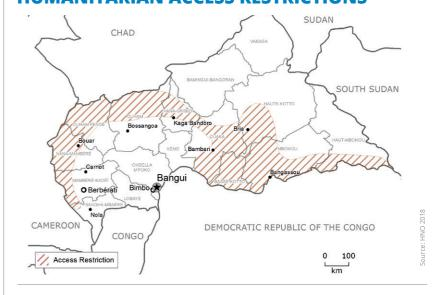
The designations emplooyed and the presentation of material in the map(s) do not imply the expression of any opinion on the part of WFP concerning the legal or constitutional status of any country, territory, city or sea, or concerning the delimitation of its frontiers or boundaries.

concerning the delimitation of its © World Food Programme 2018.

SOURCE: WEP, 25 APRIL 2018



HUMANITARIAN ACCESS RESTRICTIONS



WFP LED & CO-LED CLUSTERS

Food Security and Livelihoods Cluster

Received: US\$8.7m Requirements:US\$184.6m

Emergency Telecommunications Cluster

Number of Organizations Supported

Received: US\$0m Requirements:US\$1.5m

of the operation)

Logistics Cluster

Number of Organizations Supported

Requirements:US\$2.9m

(March 2018)

UN Humanitarian Air Service (UNHAS)

Passengers Transported

Organizations Served





Sources: OCHA FTS, 25 APRIL 2018; WFP, 16 APRIL 2018

WFP LEVEL 2 EMERGENCY



Regional Emergency Operation 200799