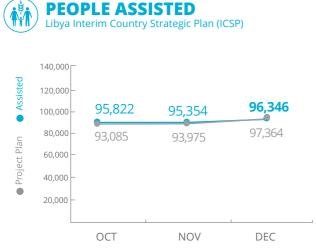
**Food Security** 

Severity of Needs

(2018 Humanitarian Needs Overview)

# Libya



Country Office

1 Warehouse

Port Closed

---- UNHAS Route

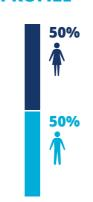
UNHAS Connection

Road Open

International Boundary

Province Boundary





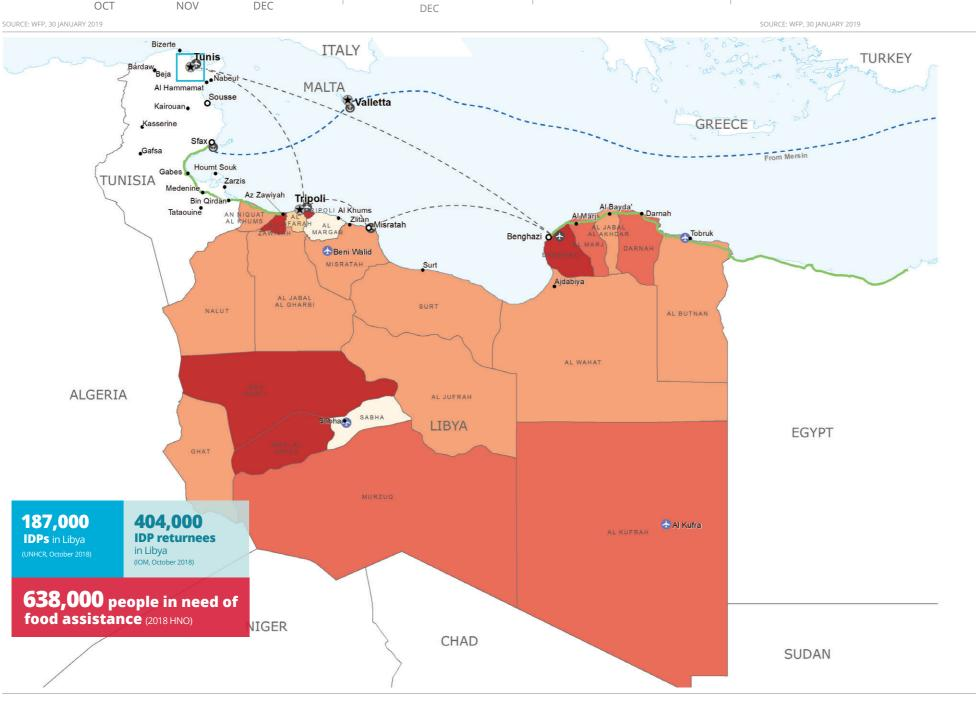
### **COOPERATING PARTNERS**

- Shiek Tahir Azzawi **Charity Organization** (STACO)
- Ayady Al Khair Society (AKS)



February – July 2019 Net funding requirement **uss5.3m** 

2019 LEVEL 2 RESPONSE **REQUIREMENTS: US\$29.9m** 



Major Town

Small Town

Intermediate Town

Sources: WFP, UNGIWG, GAUL, GLCSC, OCHA, MSNA/HNO, IOM Mational Capital

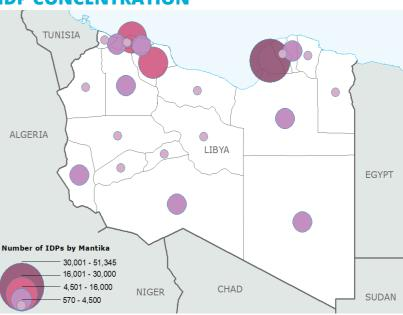
The designations employed and the presentation of material in the map(s) do not imply the expression of any opinion on the part of WFP concerning the legal or constitutional status of any country, territory, city or sea, or concerning the delimitation of its frontiers or boundaries.

© World Food Programme 2019.

## **REMOTE COUNTRY OFFICE (TUNIS)**



#### **IDP CONCENTRATION**



SOURCE: IOM DTM ROUND 21, JULY-AUGUST 2018

#### WFP-LED AND SUPPORTED SECTORS



Number of Partners



Requirements:US\$26.4m

(December)

SOURCE: OCHA FTS, 27 DECEMBER 2018

# WFP LEVEL 2 EMERGENCY



**Regional Emergency Operation 200925** 

Produced by the WFP Operations Centre (OPSCEN) jointly with Country Office and Regional Bureau Cairo.
This dashboard is based on best available information at the time of production. Future updates may vary as new informati becomes available