$\infty$ 

### SAVING LIVES **CHANGING** LIVES

April - August 2018 Projection

Minimal (Phase 1)

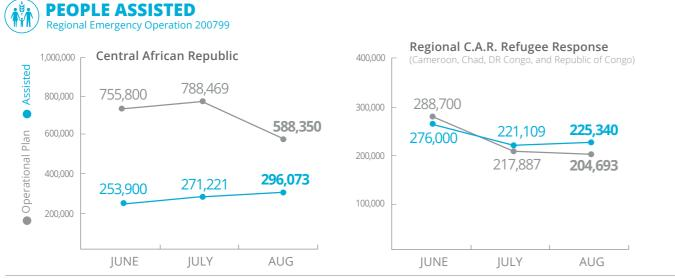
Crisis (Phase 3)

Stressed (Phase 2)

Emergency (Phase 4)

Famine (Phase 5)

# **Central African Republic**



Country Office

Sub Office

1 Warehouse

Refugee Camp



October 2018 – March 2019

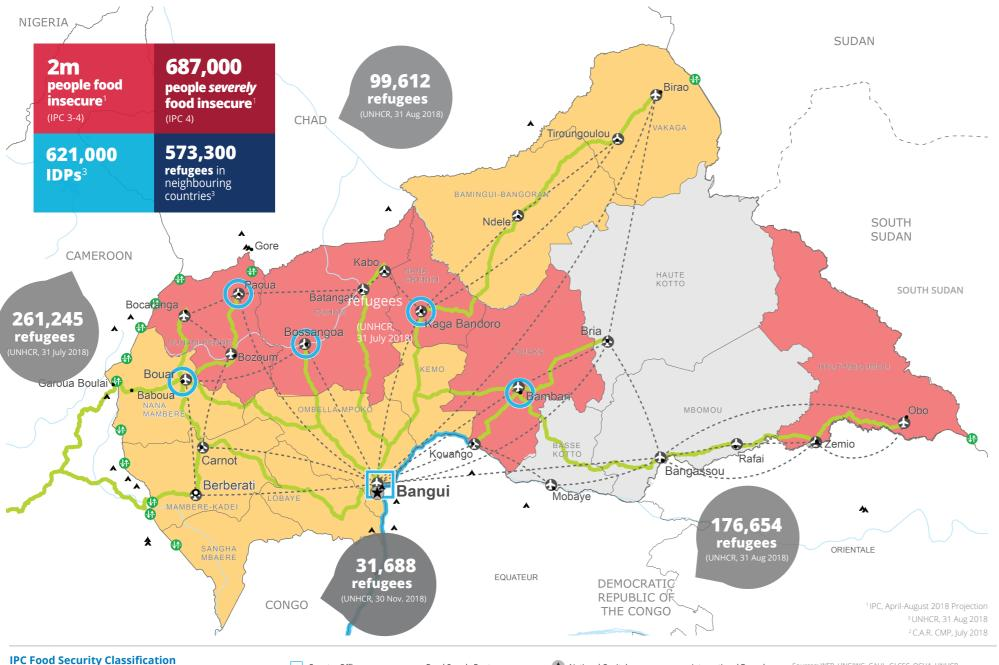
**USD64.2m** Net funding requirement

Received: USD41.7m 29% Requirement: USD144.5m

Sources: WFP, UNGIWG, GAUL, GLCSC, OCHA, UNHCR,

© World Food Programme 2018.

The designations employed and the presentation of materia in the map(s) do not imply the expression of any opinion on the part of WFP concerning the legal or constitutional status of any country, territory, city or sea, or concerning the delimitation of its frontiers or boundaries.



Road Supply Route

UNHAS Connection

Waterway Supply Route

Border Crossing Point

National Capital

Intermediate Town

Province Boundary

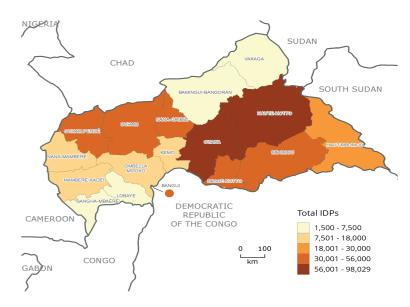
Surface Waterbody

Major Town

Small Town

#### INTERNAL DISPLACEMENT

AS OF SEPTEMBER 2018



SOURCE: COMMISSION MOUVEMENT DE POPULATIONS, SEPTEMBER 2018

#### WFP LED & SUPPORTED CLUSTERS

Received: USD38.8m

Requirements:USD184.6m

( Emergency Telecommunications Cluster

ceived: USD0.15m Requirements:USD1.5m

(total since the beginning of the operation)

( Logistics Cluster

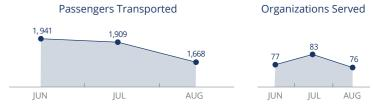
**Number of Organizations Supported** 

**Number of Organizations Supported** 

ceived: USD2.0m

(August)

## **UN Humanitarian Air Service (UNHAS)**



SOURCES: OCHA FTS, 31 AUGUST 2018; Clusters, 28 September 2018

## WFP LEVEL 2 EMERGENCY



C.A.R Interim Country Strategic Plan (2018-2020)

Produced by the WFP Operations Centre (OPSCEN) jointly with Country Office and Regional Bureau Dakar. This dashboard is based on best available information at the time of production. Future updates may vary as new information