Country Office

Field Office

Road Open

Closed Road

Road with Limited Access

Refugee / IDP Camp

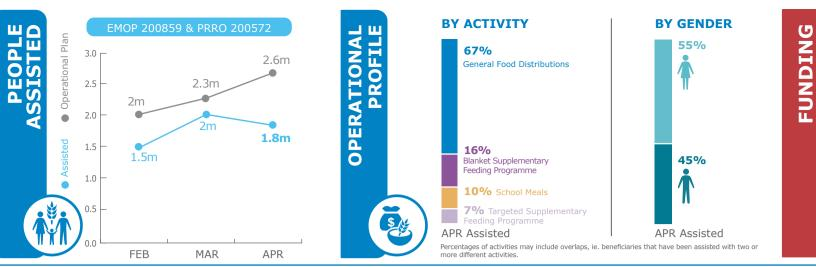
**UNHAS Connection** 

National Capital

Intermediate Town

Major Town

Small Town



Emergency Operation 200859 and Protracted Relief & Recovery Operation 200572

June - November 2017 US\$**187**m Net Funding Requirements

2017 FUNDING REQUIREMENTS Special Operation 200379

**WFP-LED & CO-LED CLUSTERS** 

Received: Total Required: US\$**1**m US\$**25**m

Special Operation 201029

48%

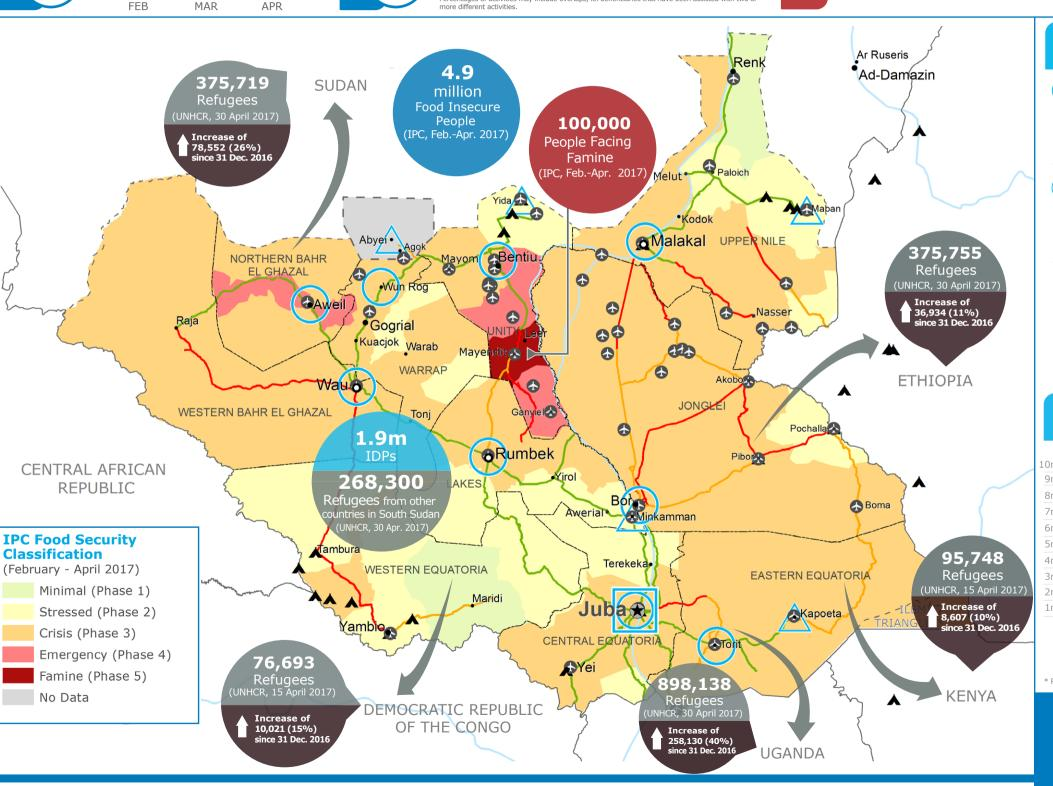
Received: Total Required: US\$28m US\$**58**m

Note: Funding for the project cycle, including carry-over

MΔR

MAR

declared in parts of Unity State



International Boundary

= = - Undetermined Boundary

State Boundary

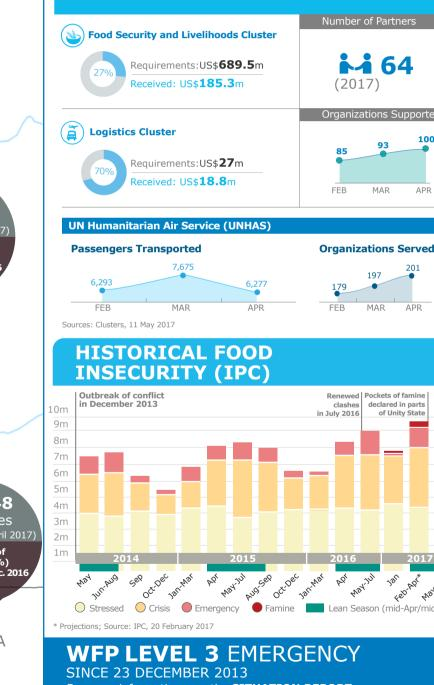
- - · Abyei Region

Sources: WFP, UNGIWG, GAUL, GLCSC, OCHA, UNHCR, IPC

documents.wfp.org/stellent/groups/public/documents/ep/WFP284303.pdf

Produced by the WFP Operations Centre (OPSCEN) jointly with

This dashboard is based on best available information at the time of production. Future updates may vary as new information becomes available.



For more information, see the **SITUATION REPORT** and COUNTRY BRIEF www.wfp.org/countries/south-sudan



EMOP 200859

The designations employed and the presentation of material in the map(s) do not imply the expression of any opinion on the part of WFP concerning the legal or constitutional status of any country, territory, city or sea, or concerning the delimitation of its frontiers or boundaries. Country Office and Regional Bureau Nairobi © World Food Programme 2017