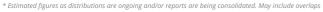


PEOPLE ASSISTED







440.000

1m

people internally

people internally

350,000

people affected by flooding in Somali Region (OCHA, 22 Ma

severely acutely

aced by drough

ETHIOPIA

7.88m

people in need

of emergency

3.5m

313.000

food assistance

(Ethiopia 2018 HDRP)



YEMEN

Berbera 0

QHargeysa

*

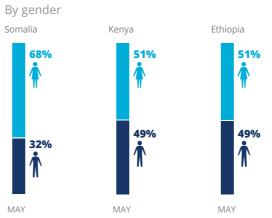
DJIBOUTI

.

*

Degehabur

Jijiaa



Bosaso



5

ETHIOPIA

KENYA

US\$ 632m



FOOD SECURITY US\$ 1,036m

OURCE: OCI	HA, 12 J





becomes available

Gaalkacyo Kebri Dehar SOUTH SUDAN ETHIOPIA Gode SOMALIA 1.3m SOMALIA 2.5m IDPs Beledweyne ILEMI TRIANGLE people food insecure Lokichokio Doolow Waajid (IPC 3-4, FSNAU Kakuma ction, June 2 Lodwar Garbahaarrey Baidoa 48,000 01,000 Marsabit Mogadishu Marka 🗙 alnourished ildren under Waji UGANDA **KENYA** Bu'aale 830,000 people affected by flooding (OCHA, 3 Eldoret **KENYA** 309,000 **people** internally displaced due to Jamaame Dadaab 2.5m **O** Kismayo Garissa people in need insecurity and of food drought Nairobi 🖈 assistance Kitui (OCHA, 22 Sept. 201 March 2018 328,000 71,500 acutely TANZANIA 332,000 people affected by flooding OMombasa Based on the Kenya Nutrition Situation Overview Arid and Semi-Arid Areas, SMART, February 2018 . 19 Mav) Hotspot Priority Priority 1 Sources: WFP, UNGIWG, GAUL, GLCSC, OCHA, UNHCR. IPC No data Refugee Camp Country Office * National Capital Woredas* Classification** Priority 2 The designations employed and the presentation of material Minimal (Phase 1) Area Office The designations employed and the presentation of materia in the map(s) do not imply the expression of any opinion on the part of WFP concerning the legal or constitutional status of any country, territory, city or sea, or concerning the delimitation of its frontiers or boundaries. © World Food Programme 2018. — Road Supply Route \bigcirc Major Town (January 2018) Priority 3 Stressed (Phase 2) Sub Office ----- International Boundary • Intermediate Town Crisis (Phase 3) Field Office Undetermined Boundary Small Town *The Hotspot Woredas only refer to Ethiopia . Emergency (Phase 4) △ Presence Office **For Somalia: Most likely scenario February - June 2018 Famine (Phase 5) For Kenya: February - April 2018

ERITREA

Gondar 0

Bahir Dar

Addis Ababa 🛖

Asosa

Mekele

Dese

Nazret 0

Hawasa

0

Dire Dawao

SAVING LIVES CHANGING LIVES



FUNDING

Net funding requirement

Net funding requirement

June- November 2018

Net funding requirements

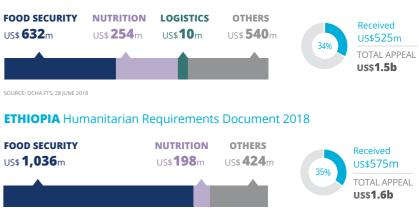
Us\$41.5m July - December 2018

Note: Includes all Protracted Relief & Recovery Operations, Country Programme and Special Operations for the drought response across Ethiopia, Kenya and Somalia

SOURCE: WFP, 12 JULY 2018

2018 HUMANITARIAN RESPONSE PLANS AND CLUSTER REQUIREMENTS

SOMALIA Humanitarian Response Plan 2018



JUNE 2018

UN Humanitarian Air Service (UNHAS)



SOURCE: WFP, 28 JUNE 2018

WFP LEVEL 2 EMERGENCY

Produced by the WFP Operations Centre (OPSCEN) jointly with Country Office and Regional Bureau Nairobi. This dashboard is based on best available information at the time of production. Future updates may vary as new informat



uss31.2m