SAVING LIVES **CHANGING** LIVES

April - August 2018 Projection

Minimal (Phase 1)

Crisis (Phase 3)

Stressed (Phase 2)

Emergency (Phase 4)

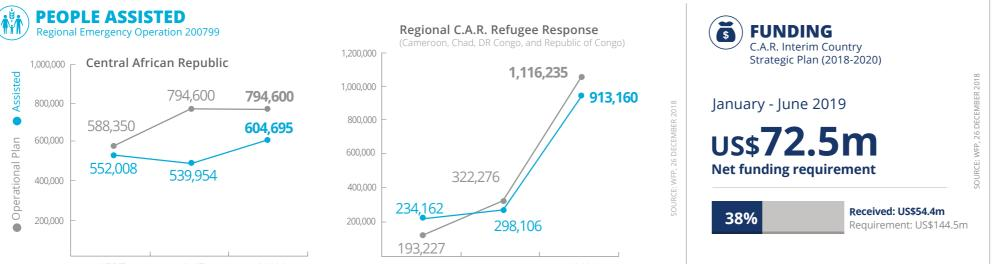
Famine (Phase 5)

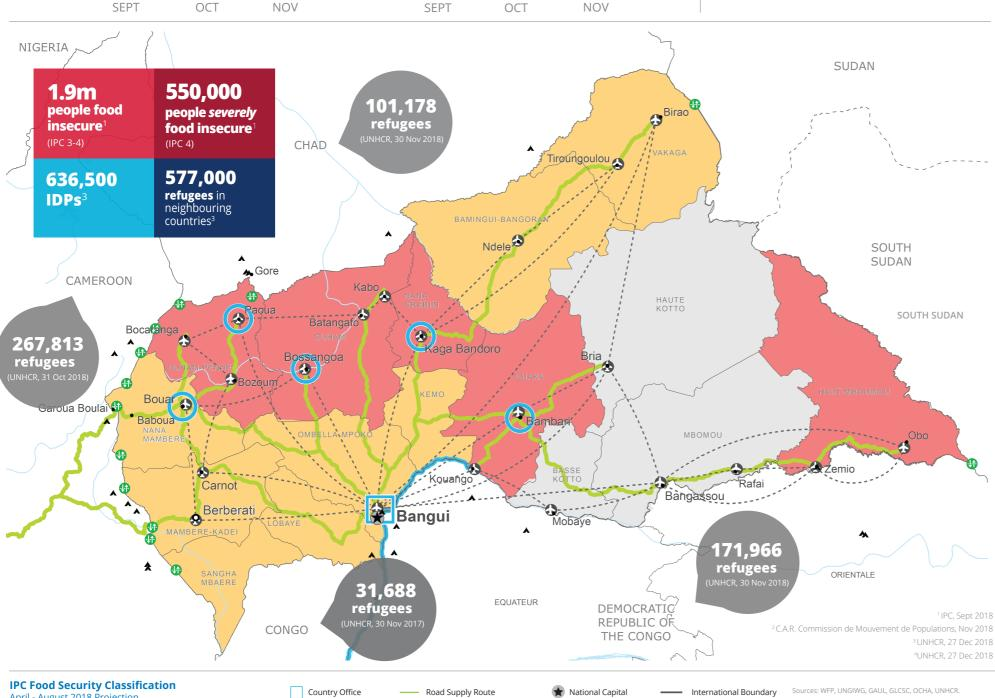
Sub Office

1 Warehouse

Refugee Camp

Central African Republic





Waterway Supply Route

Border Crossing Point

UNHAS Connection

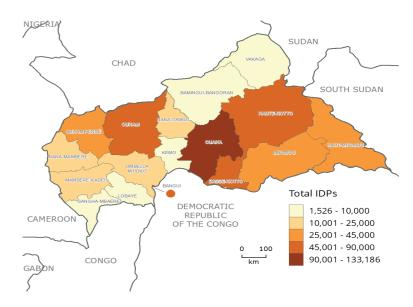
Major Town

Small Town

Intermediate Town

INTERNAL DISPLACEMENT

AS OF NOVEMBER 2018



SOURCE: COMMISSION MOLIVEMENT DE POPULATIONS NOVEMBER 2018

WFP LED & SUPPORTED CLUSTERS

Food Security Cluster 101 eceived: US\$72m Requirements:US\$184.6m

(Emergency Telecommunications Cluster

Number of Organizations Supported

eived: US\$0.4m Requirements:US\$1.5m

(total since the beginning of the operation)

Logistics Cluster

Number of Organizations Supported

ceived: US\$2.3m

(November)

UN Humanitarian Air Service (UNHAS)



SOURCES: OCHA FTS, 30 NOVEMBER 2018; Clusters, 20 DECEMBER 2018

WFP LEVEL 2 EMERGENCY



The designations employed and the presentation of materia in the map(s) do not imply the expression of any opinion on the part of WFP concerning the legal or constitutional status of any country, territory, city or sea, or concerning the delimitation of its frontiers or boundaries.

© World Food Programme 2018.

Surface Waterbody

C.A.R Interim Country Strategic Plan (2018-2020)

Produced by the WFP Operations Centre (OPSCEN) jointly with Country Office and Regional Bureau Dakar. This dashboard is based on best available information at the time of production. Future updates may vary as new information