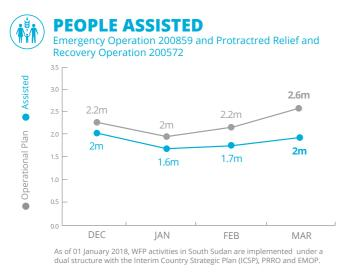
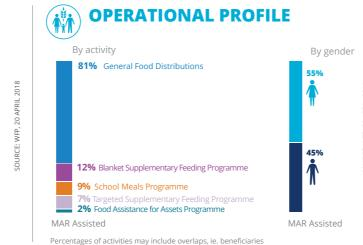
$\infty$ 

## **South Sudan**





that have been assisted with two or more different activities



Received: USD258.2m 24%

63%

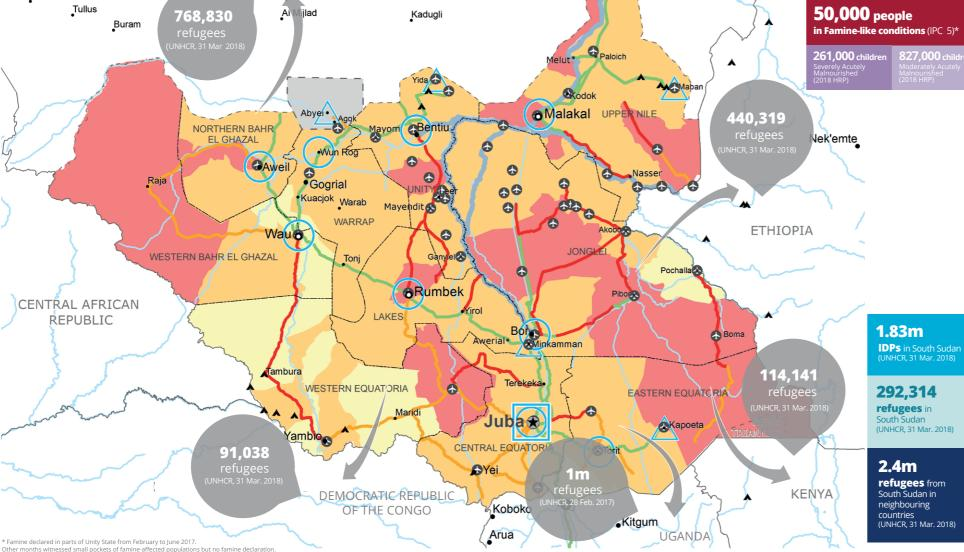
population

\* PROIECTIONS: SOURCE: IPC. FEBRUARY 2018

# **HISTORICAL FOOD INSECURITY (IPC)** Outbreak of conflict in December 2013

● Stressed ● Crisis ● Emergency ● Famine Lean Season (mid-Apr/mid-Aug)

#### Ghubaysh Dilling **o** Nyala 6.3m people Ar Ruseris food insecure Ad-Damazin SUDAN Abu Rahad al Jibeha Bardi Tullus Al Mijlad 768.830 Kadugli 261,000 children lelut \*\* Yida 🚓



### WFP LED & CO-LED CLUSTERS

(🏊) Food Security and Livelihoods Cluster

**Number of Partners** 

Received: USD142m Requirements:USD727.6m

Received: USD7.9m

Received: USD11.7m

Requirements: USD183.4m

Requirements:USD28.7m

(2017)

(a) Logistics Cluster

**Number of Oranisations** supported

61

(March)

Nutrition Cluster

**Number of Partners** 

(February)

SOURCES: OCHA FTS, 20 APRIL 2018; WFP, 13 APRIL 2018

## **▼ UN Humanitarian Air Service (UNHAS)**





SINCE 23 DECEMBER 2013

IASC LEVEL 3 EMERGENCY SINCE 1 JULY 2015

www.wfp.org/countries/south-sudan



South Sudan Interim Country Strategic Plan http://documents.wfp.org/stellent/groups/public/documents/ep/WFP284303.pdf

Produced by the WFP Operations Centre (OPSCEN) jointly with Country Office and Regional Bureau Nairobi. This dashboard is based on best available information at the time of production. Future updates may vary as new information

SAVING LIVES **CHANGING** 

LIVES

Minimal (Phase 1) Emergency (Phase 4) Famine (Phase 5)

Crisis (Phase 3)

IPC Food Security Classification (February-April 2018)

No Data

Country Office Sub Office 

Refugee Camp

— Road Open Road with Restricted Access Closed Road

UNHAS Connection

National Capital Major Town

International Boundary

---- Undetermined Boundary

Small Town

State Boundary

 Intermediate Town - - - Abvei Region The designations emplooyed and the presentation of material in the map(s) do not imply the expression of any opinion on the part of WFP concerning the legal or constitutional status of any country, territory, (it) or sea, or concerning the delimitation of its frontiers or boundaries. © World Food Programme 2018.

Sources: WEP, UNGIWG, GAUL, GLCSC, OCHA, UNHCR.