wfp.org

Field Office

Sub Office

PRRO 200832 NET FUNDING REQUIREMENTS PEOPLI SSISTE Protracted Relief & 900.000 DIN Recovery Operation (PRRO) 200832 658,607 662,770 750,000 653,452 US\$**55.4**m (77%) END. 599,462 Net Funding Requirements 600,000 653,462 494,187 450,000 300,000 150,000 US\$**16.1**m SEPT OCT NOV

Special Operation 200789 Humanitarian Air Services (UNHAS) 75%

2016 Received: | 2016 Required: US\$29m US\$22m

Special Operation 200864

Special Operation 200661 Food Security Cluster Coordinat

38%

2016 PROJECT RESOURCES: COMMON SERVICES

The designations employed and the presentation of material in the map(s) do not imply

status of any country, territory, city or sea, or concerning the delimitation of its frontiers

the expression of any opinion on the part of WFP concerning the legal or constitutional

2016 Received: | 2016 Required: US\$2m US\$**1**m

Special Operation 200747

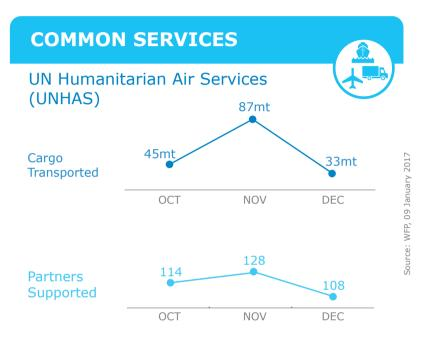
0%

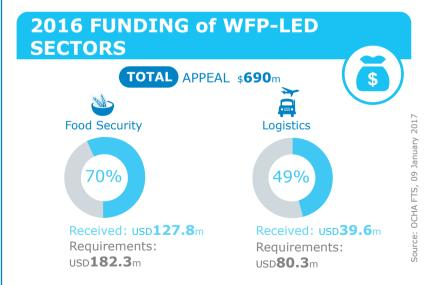
US\$**1**m

OPERATIONAL CHALLENGES Insecurity









WFP LEVEL 2 EMERGENCY

SINCE 12 DECEMBER 2013

For more information, see the **SITUATION REPORT** and **COUNTRY BRIEF** www.wfp.org/countries/congo-democratic-republic



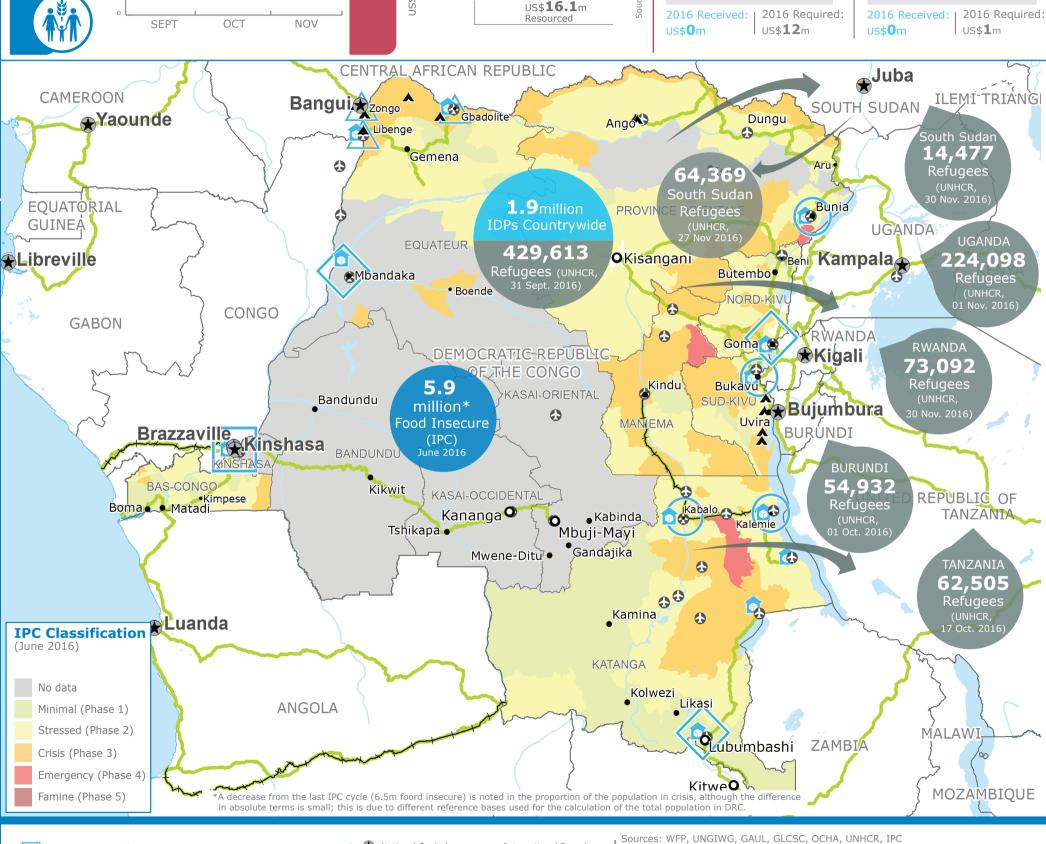
http://documents.wfp.org/stellent/groups/public/documents/ep/WFP284303.pdf

PRRO 200832

Produced by the WFP Operations Centre (OPSCEN) jointly with

Country Office and Regional Bureau Johannesburg

This dashboard is based on best available information at the time of production. Future updates may vary as new information becomes available.



International Boundary

or boundaries.

© World Food Programme 2017

Province boundary

Surface Waterbody

River

National Capital

Intermediate Town

O Major Town

Small town

UNHAS Connection

Road Supply Route