∞

SAVING LIVES **CHANGING** LIVES

/ Field Office

1 Warehouse

->- Sea Route Open

->- Sea Route Closed

Refugee Camp

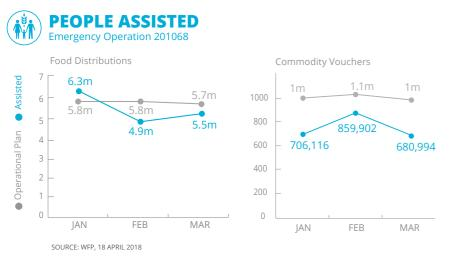
Transit Camp

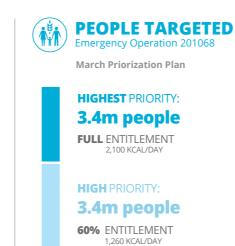
Port with Restricted Access

Port Open

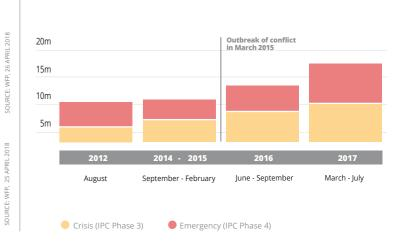
Port Closed

Yemen

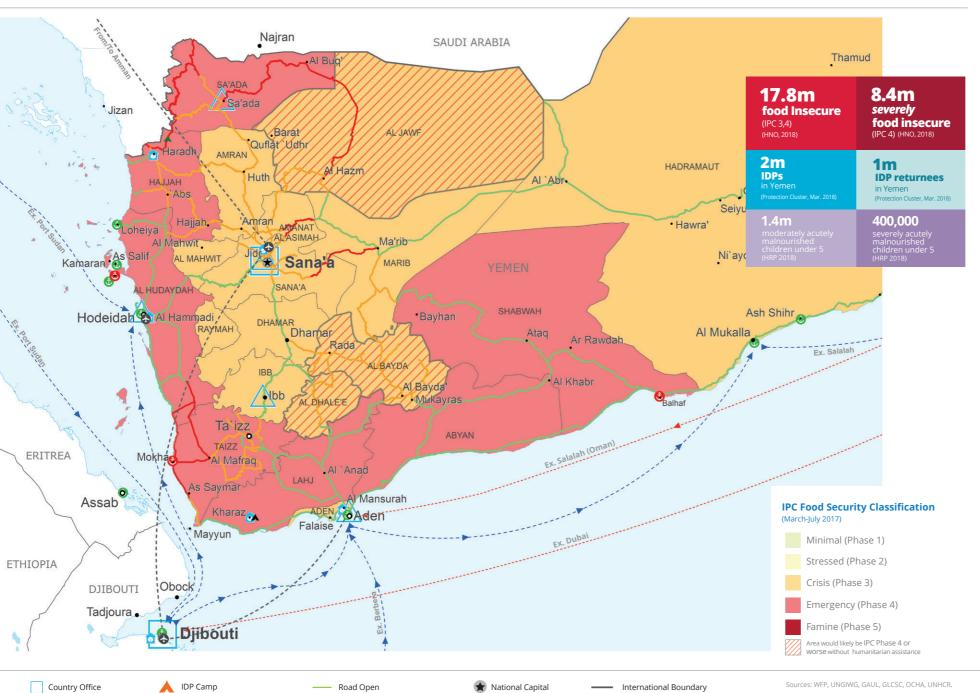








HISTORICAL FOOD INSECURITY (IPC)



Major Town

Small Town

Intermediate Town

— Governariate Boundary

Surface Waterbody

River

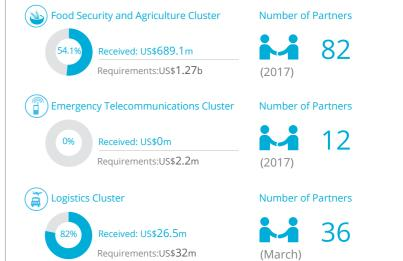
Road with Restricted Access

Closed Road

---- UNHAS Route

UNHAS Connection

WFP LED & CO-LED CLUSTERS



▼ UN Humanitarian Air Service (UNHAS)





SOURCES: OCHA FTS, 27 APRIL 2018; WFP, 25 APRIL 2018

WFP LEVEL 3 EMERGENCY **SINCE 03 JULY 2015**

IASC LEVEL 3 EMERGENCY SINCE 1 JULY 2015

www.wfp.org/countries/yemen



Regional Emergency Operation 201068 http://documents.wfp.org/stellent/groups/public/documents/ep/WFP284303.pdf

Produced by the WFP Operations Centre (OPSCEN) jointly with Country Office and Regional Bureau Cairo. This dashboard is based on best available information at the time of production. Future updates may vary as new information

The designations emplooyed and the presentation of material in the map(s) do not imply the expression of any opinion on the part of WFP concerning the legal or

constitutional status of any country, territory, city or sea, or concerning the delimitation of its frontiers or boundaries.

© World Food Programme 2018.