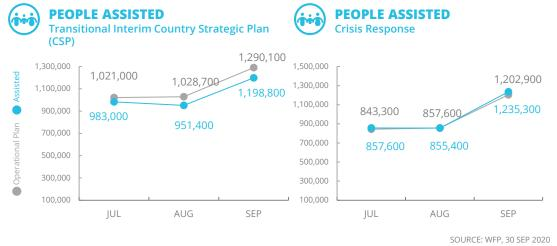
Crisis (Phase3)

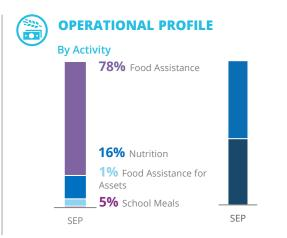
Field Office

Minimal (Phase1) Emergency (Phase 4)

Stressed (Phase2) Famine (Phase5)

Mali





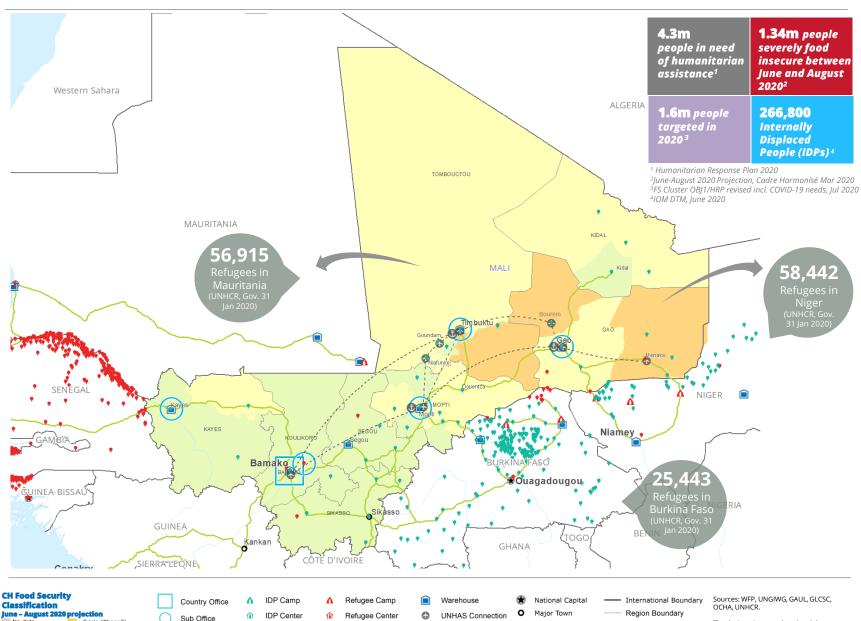
SOURCE: WFP, 20 JUL 2020

The designations employed and the presentation of material in the map(s) do

not imply the expression of any opinion on the part of WFP concerning the legal or constitutional status of any country,

territory, city or sea, or concerning the delimitation of its frontiers or boundaries.

© World Food Programme 2020.



Refugee Location

---- UNHAS Route

Intermediate Town

Small town

IDP CONCENTRATION MAP As of September 2019 Number of IDPs by Region September 2019 (DTM) ALGERIA

(3

FUNDING

Mali Transitional Interim Country Strategic Plan (T-ICSP)

November 2020 - April 2021

us\$20.6m

Net funding requirements

29%

Requirements: US\$ 70.2m

WFP-LED AND SUPPORTED CLUSTERS

FOOD SECURITY CLUSTER



UN HUMANITARIAN AIR SERVICES (UNHAS)





2A (🗬

WFP LEVEL 3 EMERGENCY

Level 2 Emergency since 12 January 2012 and part of the Central Sahel Level 3 Emergency since 09 September 2019

For more information, see the SITUATION REPORT and COUNTRY BRIEF

Mali Transitional ICSP

Produced by the WFP Operations Centre (OPSCEN) jointly with Country Office and Regional Bureau Dakar. This dashboard is based on best available information at the time of production.

Future updates may vary as new information becomes available.