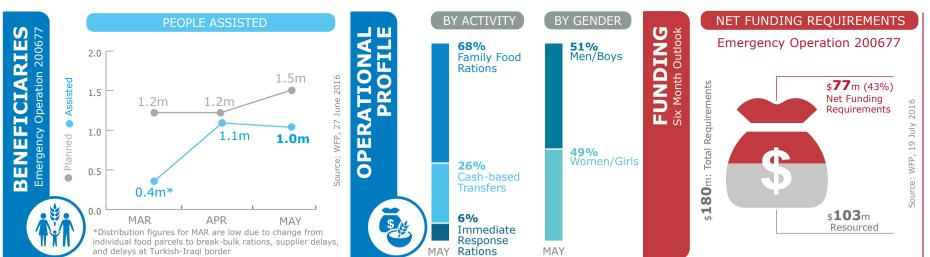
wfp.org



Special Operation 200746 LOGS and ETC

71%

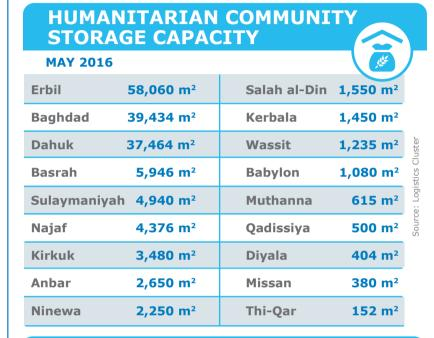
Total Requirements: Received: \$10.8m \$15.1m

OPERATIONAL CHALLENGES





Resources





2016 FUNDING of WFP-LED or

\$**2.4**m

Received \$0.6m Requirements: \$1.5m

WFP LEVEL 3 EMERGENCY

SINCE 11 AUGUST 2014

IASC LEVEL 3 EMERGENCY SINCE 13 AUGUST 2014

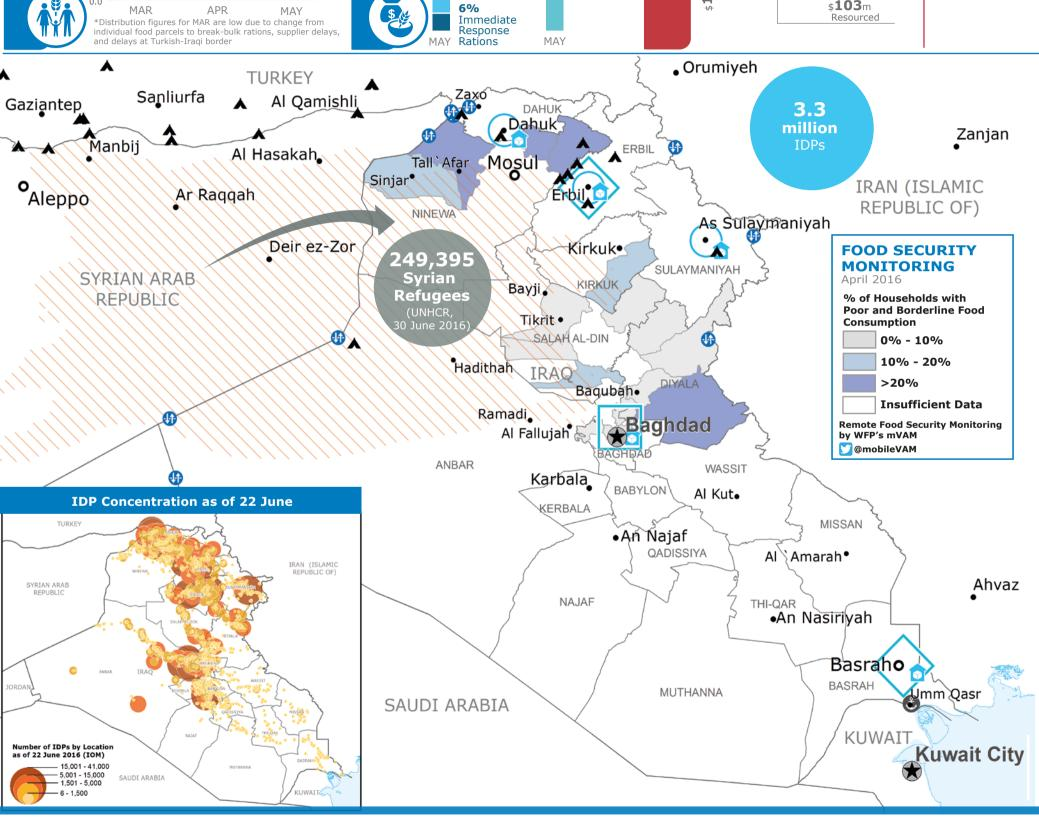
\$238.9m

Check the COUNTRY BRIEF and SITUATION REPORT http://www.wfp.org/countries/irag

 International boundary Sources: WFP, UNGIWG, GAUL, GLCSC, OCHA, UNHCR, IOM, INSO The designations employed and the presentation of material in the map(s) do not imply the expression of any opinion on the part of WFP concerning the legal or constitutional status of any country, territory, city or sea, or concerning the delimitation of its frontiers or boundaries. © World Food Programme 2016

Produced by the WFP **Operations Centre (OPSCEN)** jointly with Country Office and Regional Bureau Cairo

This dashboard is based on best available information at the time of production. Future updates may vary as new information becomes available



National Capital

Intermediate Town

Major Town

Small Town

Region boundary



Country Office

Area Office

Sub Office

Warehouse

Area

Border Crossing Point

Restricted Access

IDP Camp

▲ Refugee Camp

▲ IDP Camp Under

Construction