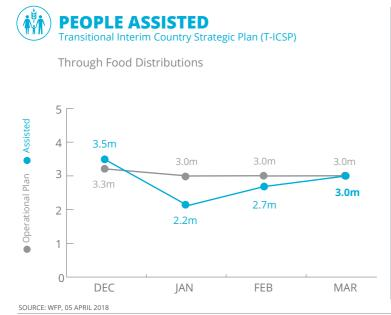
∞



trbid

/ As Salt

Regular Deliveries

Cross-line Deliveries

Cross.border Deliveries

Dar'a

Amman

ISRAEL

State of

Palestine /

Madaba•

FDP

Jerusalem :

Food Distribution •

Points (FDP)

(lanuary 2018)

AS-SWEIDA

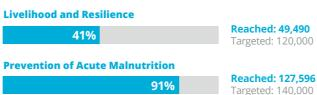
Country Office

Sub Office

/ Field Office

Warehouse

OTHER ACTIVITIES MARCH 2018



Treatment of Moderate Acute Malnutrition Reached: 1,322 Targeted: 8,875

Reached: 20,587

Targeted: 20,038

Support to Pregnant and Nursing Women 82%

School Meals

14%

Reached: 451,439 90% Targeted: 500,000

FUNDING Syria Transitional Interim Country-Strategic Plan (T-ICSP)

May - October 2018

us\$176.1m **Net funding requirement**

2018 LEVEL 3 RESPONSE

29%

Received: US\$229.3m Requirement: US\$792.2m

SOURCE: WFP, 26 APRIL 2018

Kiziltepe-Ad TURKEY Sanliurfa Nusaybin-Qamish Gaziantep Adana Al Yaroubiya Ceylanpinar-Ras Al Ayn Qamishly **D** Bab As Salama S_____Akcakale-Ta Mercin Afrin 🚻 Al-Hasakeh Manbij Aleppo Antakya Bab al Hawa AL-HASAKEH AR-RAQQA ALEPPO dleb Ar-Raqqa 1D LEB **CLATTAKIA** Lattakia • peir-ez-Zor ¶ama H A M A 6.5m 10.5m DEIR-EZ-ZOR Mediterranean Sea TARTOUS people food in need of (†) food and insecure¹ livelihood **M**Homs support² Abu •Tripoli HOMS 5.6m 6.6m IDPs refugees Beirut LEBANON in neighboring countries³ Ů/ IRAQ **Damascus** 65,500 18,700 Nouma 🏠 Sidon Eastern Al Waleed RURAL Ghouta D A M A S C U S **9**Tyre QUNEITRA DAR'A

SAUDI ARABIA

Sporadically Open Border Crossing Point Intermediate Town

National Capital

Major Town

International Boundary

Governator Boundary

Surface Waterbody

River

JORDAN

— Road Supply Route

Port

Open Border Crossing Point

Sources: OCHA, WFP, GLCSC, UNGIWG, UNHCR, Geonames

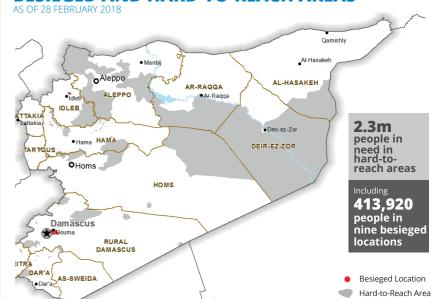
²2018 Svria Humanitarian Needs Overview

3 OCHA, 24 April 2018

2018 Svria Humanitarian Needs Overview / Global Report on Food Crises 2018

The designations emplooyed and the presentation of material in the map(s) do not imply the expression of any opinion on the part of WFP concerning the legal or constitutional status of any country, territory, city or sea, or concerning the delimitation of its frontiers or boundaries. © World Food Programme 2018.

BESIEGED AND HARD-TO-REACH AREAS



SOURCE: OCHA, 02 APRIL 2018

WFP LED & CO-LED CLUSTERS



Received: US\$200.7m

(Emergency Telecommunications Cluster

Requirements:US\$1.3b

Number of Organizations Supported

Number of Partners



Received: US\$0.1m Requirements:US\$0.8m (2018)

(2018)

(🚡) Logistics Cluster

Received: US\$2.5m Requirements:US\$12.5m

Cargo Transported (M3) DEC

58 (March)



Relief Goods Stored (m³) FEB MAR

Number of Organizations Supported

Nutrition Cluster

Received: US\$20.2m Requirements:US\$70.7m Number of Partners

(February)

SOURCES: OCHA FTS, 27 APRIL 2018; CLUSTERS, 19 APRIL 2018

WFP LEVEL 3 EMERGENCY

SINCE 14 DECEMBER 2012

IASC LEVEL 3 EMERGENCY SINCE 15 JANUARY 2013

For more information, see the SITUATION REPORT and COUNTRY BRIEF www.wfp.org/countries/syria



Syria Transitional Interim Country Strategic Plan http://documents.wfp.org/stellent/groups/public/documents/ep/WFP284303.pdf

Produced by the WFP Operations Centre (OPSCEN) jointly with Country Office and Regional Bureau Dakar. This dashboard is based on best available information at the time of production. Future updates may vary as new information