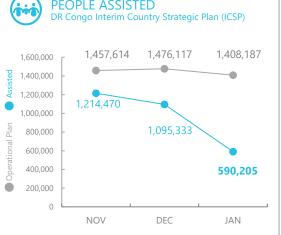
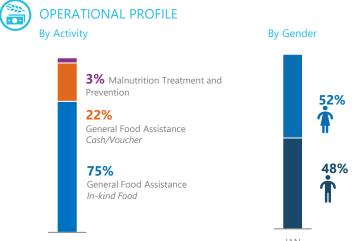
Democratic Republic of Congo







March – August 2020

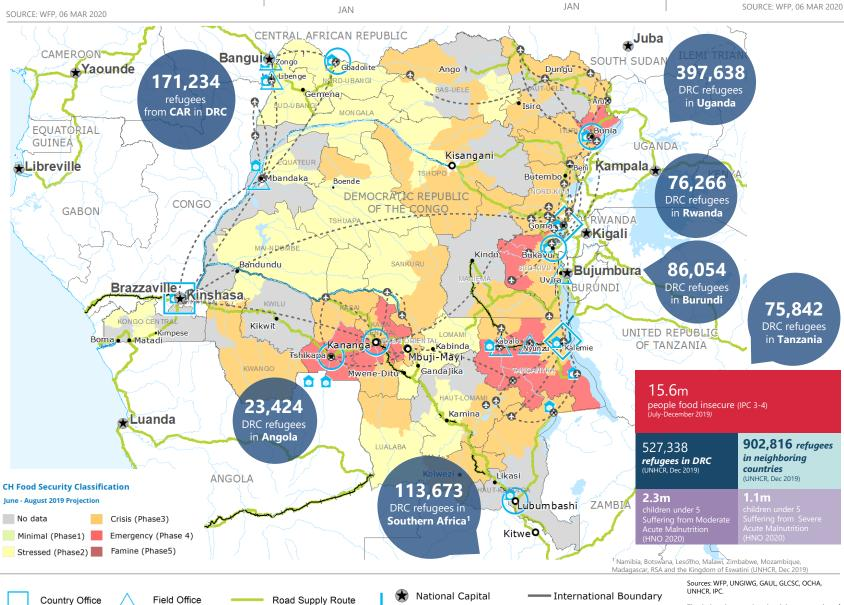
US\$**156m Net funding requirements**

The designations employed and the presentation of

material in the map(s) do not imply the expression of any opinion on the part of WFP concerning the legal

or constitutional status of any country, territory, city or sea, or concerning the delimitation of its frontiers

© World Food Programme 2020.



O Major Town

· Small town

Intermediate Town

Railway Supply Route

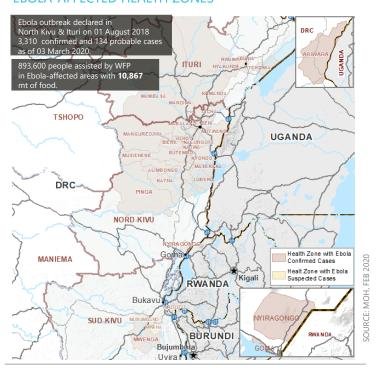
Water Supply Route

Province boundary

Surface Waterbody

River

EBOLA-AFFECTED HEALTH ZONES



WFP-LED AND SUPPORTED CLUSTERS

FOOD SECURITY AND LIVELIHOOD CLUSTER



Received: US\$270m Required: US\$648m Number of Partners (Feb) 70

LOGISTICS CLUSTER



Received: US\$ 9m Required: US\$11.3m 91

T UN HUMANITARIAN AIR SERVICES (UNHAS)





SOURCE: WFP, 06 MAR 2020

WFP LEVEL 3 EMERGENCY

SINCE 06 OCTOBER 2017



Produced by the WFP Operations Centre (OPSCEN) jointly with Country Office and Regional Bureau Johannesburg. This dashboard is based on best available information at the time of production. Future updates may vary as new information becomes available.

Area Office

Sub Office

Warehouse

Refugee Camp