


RATI

Ш

**a** 

0



2016 PROJECT RESOURCES

Special Operation 200746\* LOGS and ETC

100%

Received: | Total Requirements: US\$**7.5**m US\$**4.7**m

\* A Budget Revision is ongoing and will increase the budget to reflect operational requirements for the Mosul preparedness and response.



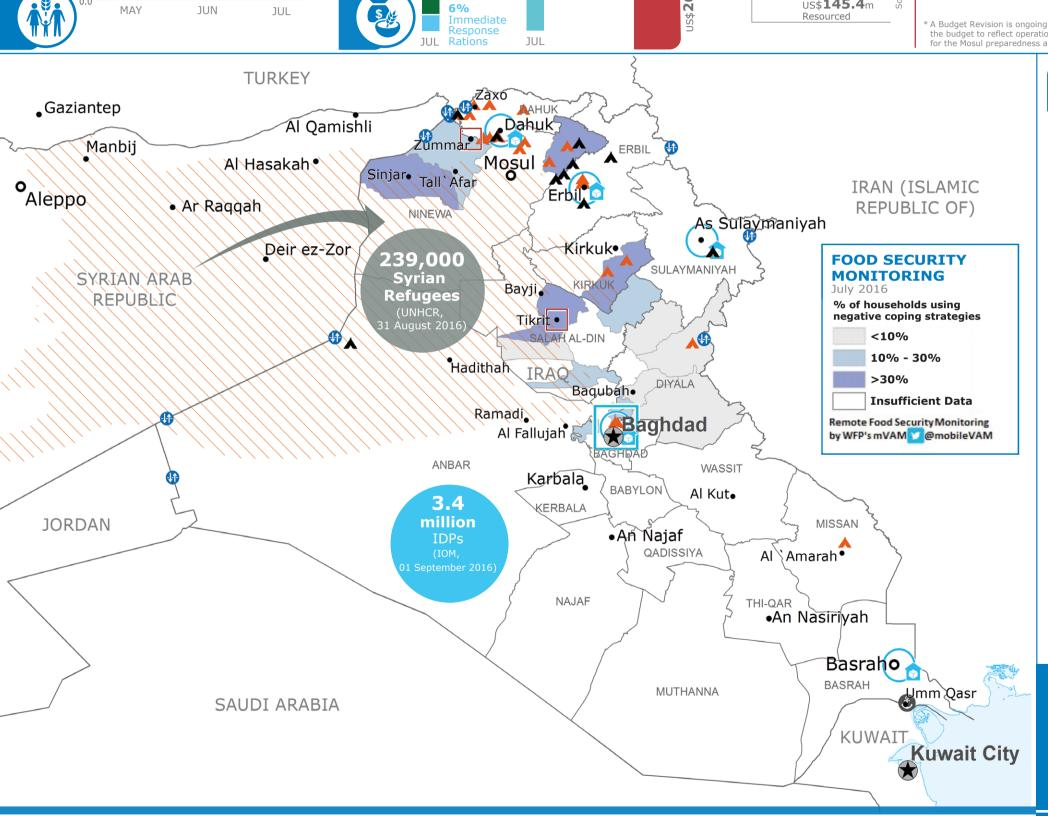
Insecurity

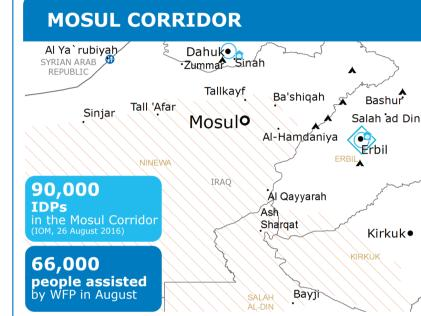
Humanitarian Access

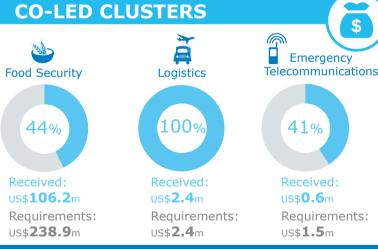


入→ **Population Movement** 









2016 FUNDING of WFP-LED or

## WFP LEVEL 3 EMERGENCY SINCE 11 AUGUST 2014

IASC LEVEL 3 EMERGENCY SINCE 13 AUGUST 2014

For more information, see the **SITUATION REPORT** and COUNTRY BRIEF www.wfp.org/countries/iraq



Country Office Sub Office

Warehouse

Border Crossing Point Logistics Hub Planned

IDP Camp Refugee Camp Restricted Access Area

National Capital Major Town

Small Town

Intermediate Town

International boundary Region boundary

Sources: WFP, UNGIWG, GAUL, GLCSC, OCHA, UNHCR, IOM, INSO The designations employed and the presentation of material in the map(s) do not imply the expression of any opinion on the part of WFP concerning the legal or constitutional status of any country, territory, city or sea, or concerning the delimitation of its frontiers or boundaries. © World Food Programme 2016

Produced by the WFP Operations Centre (OPSCEN) jointly with Country Office and Regional Bureau Cairo

This dashboard is based on best available information at the time of production. Future updates may vary as new information becomes available