# **Democratic Republic of Congo**



 $\infty$ 

 $\bigcirc$ 

 $\frown$ 

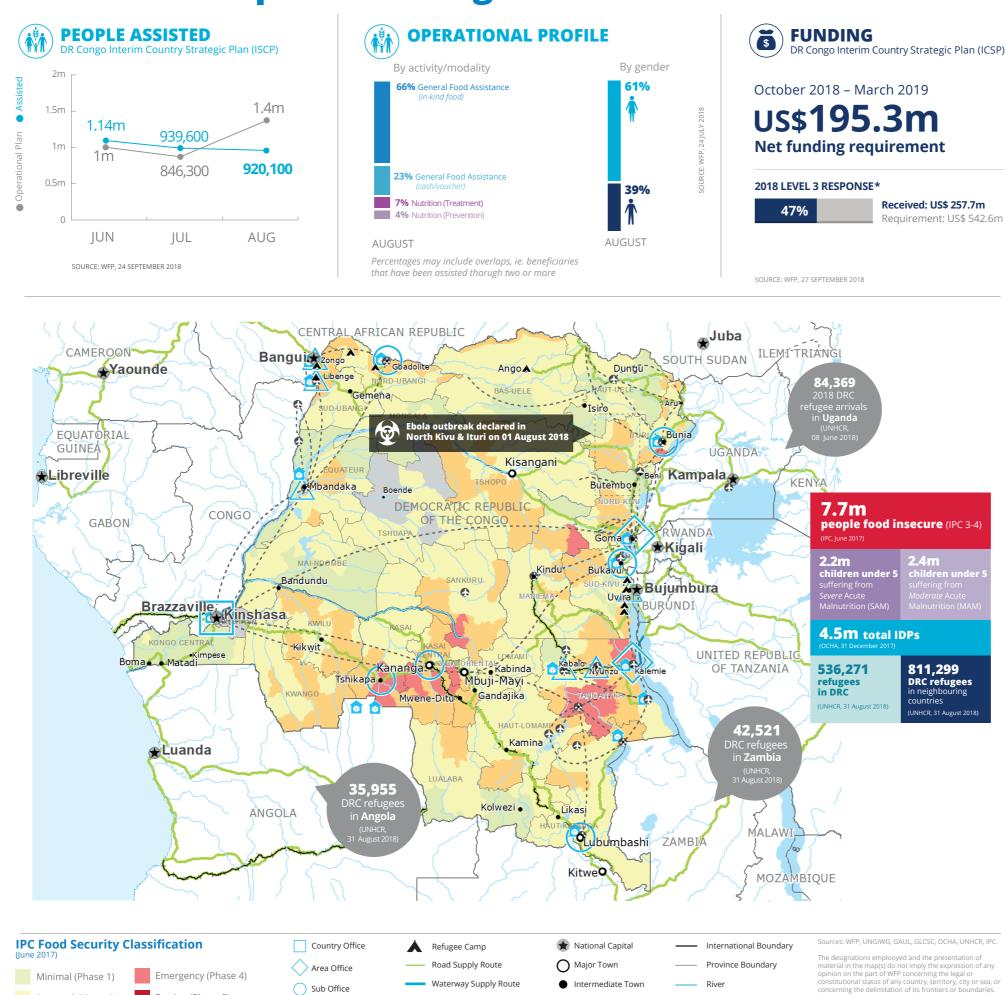
etepmber

 $\widetilde{\mathcal{O}}$ 

ashboard

 $\check{\Box}$ 

Emergency



Waterway Supply Route

Railway Supply Route

Sub Office

∧ Field Office

1 Warehouse

Famine (Phase 5)

No Data

Stressed (Phase 2)

Crisis (Phase 3)

Intermediate Town

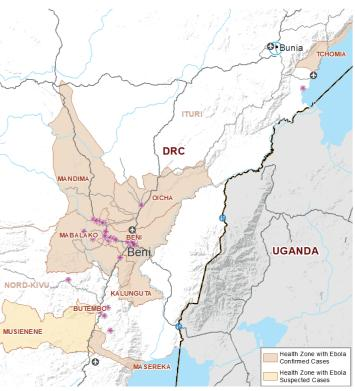
Small Town

River

Surface Waterbody

© World Food Programme 2018.

### **EBOLA AFFECTED HEALTH ZONES**



SOURCE: WHO 30 AUGUST 2018

## **WFP LED & SUPPORTED CLUSTERS**

#### () Food Security and Livelihood Cluster

19.8%

639

Received: US\$115.1m Requirements:US\$580.1m (August)

Number of Partners



#### ( ) Logistics Cluster

eceived: US\$2.8m equirements:US\$4.4m

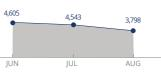
## Number of Organizations Supported

(August)

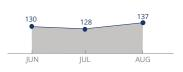


# **X** UN Humanitarian Air Service (UNHAS)

#### Passengers Transported







SOURCES: OCHA FTS, 25 SEPTEMBER 2018; WFP, 24 SEPTEMBER 2018; CLUSTERS, 24 SEPTEMBER 2018

# WFP LEVEL 3 EMERGENCY

SINCE 06 OCTOBER 2017 (LEVEL 2 EMERGENCY SINCE 12 DEC 2013)

For more information, see the SITUATION REPORT and COUNTRY BRIEF www.wfp.org/countries/congo-democratic-republic

2A 😑 Interim Country Strategic Plan (2018-2020)

Produced by the WFP Operations Centre (OPSCEN) jointly with Country Office and Regional Bureau Johannesburg. This dashboard is based on best available information at the time of production. Future updates may vary as new becomes available.