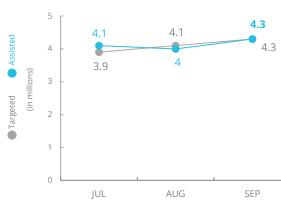
## **PEOPLE ASSISTED** Syria Interim Country Strategic Plan (ICSP)



Warehouse

----- Armistice Boundary

Open Border Crossing Point

International Boundary

Governorate Boundary

Sporadically Open Border Crossing


Country Office

Sub Office

Field Office

Road Supply Route

# **OPERATIONAL PROFILE** By Activity (September)



51% Livelihood and Resilience

27% Support to Pregnant and Nursing Women

91% Treatment of Moderate Acute Malnutrition

Prevention of Moderate Acute Malnutrition 76%

Targeted: 4,261,430 Assisted: 4.316.260

Targeted: 40,000 Assisted: 20,400

Targeted: 120,000 Assisted: 32,950

Targeted: 53,670 Assisted: 48,990

Targeted: 15,500 Assisted: 5,250

Targeted: 203,790 Assisted: 155,890



November 2019 - April 2020

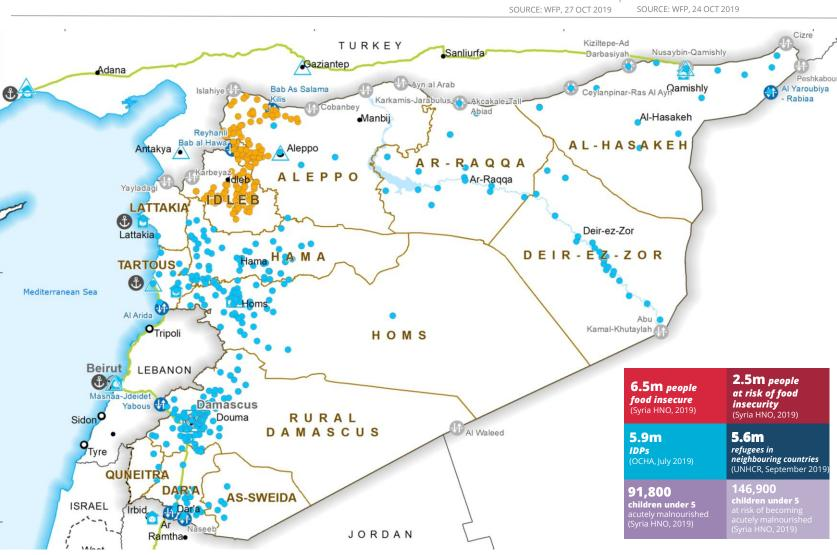
us\$229.9m

**Net funding requirements** 

# 2019 LEVEL 3 RESPONSE

Requirements: US\$737.8m Funded: US\$553.9m

75%



National Capital

Intermediate Town

Major Town

1

# Food Distribution Points (FDP)

Regular Deliveries (427)

Cross-border Deliveries (596)

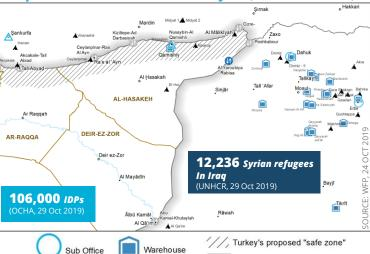
Values in parenthesis indicate the number of FDP Approx. 66% of total FDP are displayed on this map

Sources: WFP, UNGIWG, GeoNames, GAUL, GLCSC, OCHA, UNHCR

The designations employed and the presentation of material in the map(s) do not imply the expression of any opinion on the part of WFP concerning the legal or constitutional status of any country, territory, city or sea, or concerning the delimitation of its frontiers or

© World Food Programme 2019

# **Displacements North-Eastern Syria** (09 – 24 October)



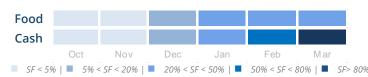
# **AVERAGE MONTHLY FUNDING REQUIREMENTS**

A Refugee Camp



# **EXPECTED SHORTFALLS**

Field Office



### **WFP-LED AND SUPPORTED CLUSTERS**







International boundary

Governorate boundary





# 1 LOGISTICS CLUSTER

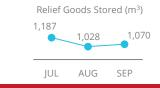












Gender and Age Marker

#### WFP LEVEL 3 EMERGENGY SINCE 14 DECEMBER 2012

or more information, see the SITUATION REPORT and COUNTRY BRIEF

Syria Interim Country Strategic Plan

Produced by the WFP Operations Centre (OPSCEN) jointly with Country Office and Regional Bureau Cairo. This dashboard is based on best available information at the time of production. Future updates may vary as new information becomes available.