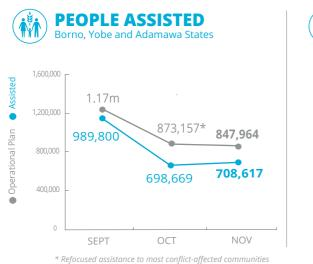
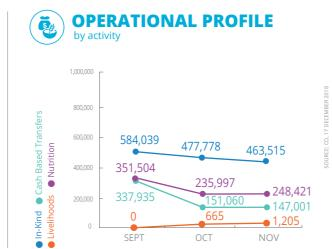
# SAVING LIVES LIVES

# **Nigeria**



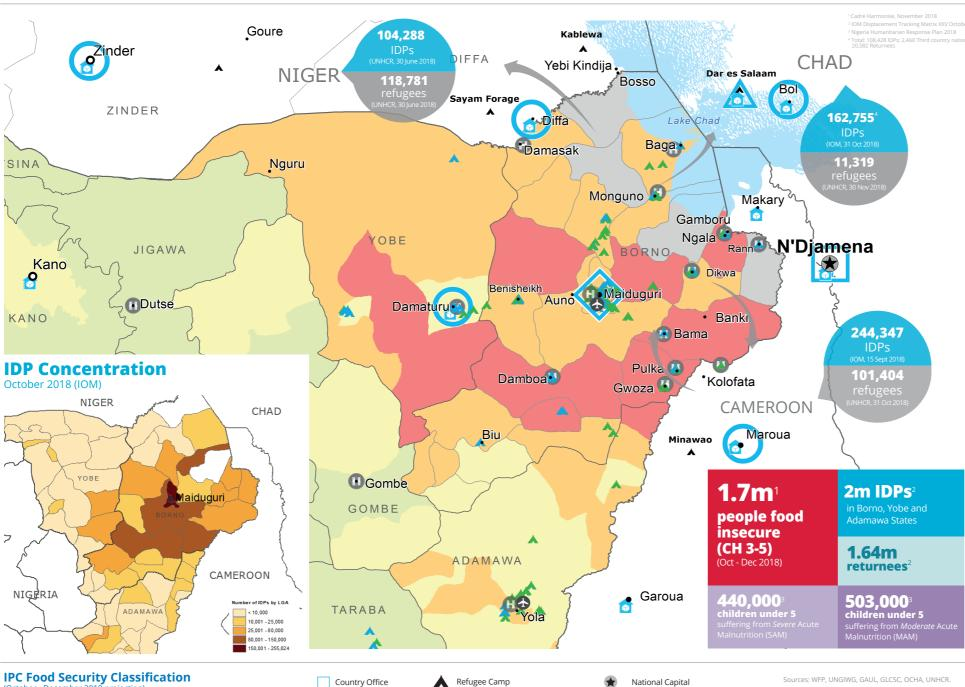


Figures should not be added to avoid double-counting

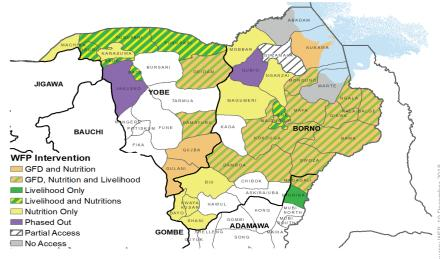


Received: US\$3m

2018 Requirement: US\$10.6m



WFP OPERATIONAL PRESENCE



### WFP-LED AND SUPPORTED SECTORS

( Food Security and Livelihoods Sector

**Number of Partners** 



Received: US\$330m equirements:US\$435m

( 🕤 ) Emergency Telecommunications Sector

**Number of Organizations Supported** 



Received: US\$2.42m Requirements:US\$4.4m (November)

( Logistics Sector

**Number of Organizations Supported** 



Received: US\$4.3m Requirements:US\$4.3m

(November)

## **UN Humanitarian Air Service (UNHAS)**





For more information, see the SITUATION REPORT and COUNTRY BRIEF www.wfp.org/countries/nigeria



**Regional Emergency Operation 200777** http://documents.wfp.org/stellent/groups/public/documents/ep/WFP284303.pdf

Produced by the WFP Operations Centre (OPSCEN) jointly with Country Office and Regional Bureau Dakar. This dashboard is based on best available information at the time of production. Future updates may vary as new information

**IPC Food Security Classification** 

Emergency (Phase 4) Minimal (Phase 1) Famine (Phase 5) Stressed (Phase 2)

Crisis (Phase 3)

Country Office Area Office Sub Office

Field Office

1 Warehouse

Refugee Camp IDP Camp ▲ IDP Collective Center

UNHAS Connection

Ad-Hoc Rotary-Wing Destination

Major Town

Intermediate Town

International Boundary

Region Boundary

The designations employed and the presentation of materia in the map(s) do not imply the expression of any opinion on the part of WFP concerning the legal or constitutional status of any country, territory, city or sea, or concerning the delimitation of its frontiers or boundaries. © World Food Programme 2018.

**CHANGING**