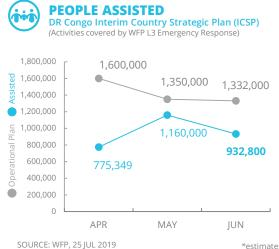
Democratic Republic of Congo



Field Office

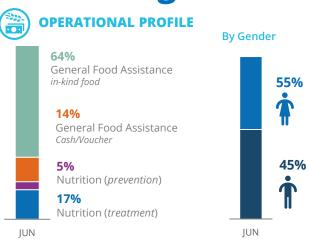
Warehouse

Refugee Camp

Country Office

Area Office

Sub Office

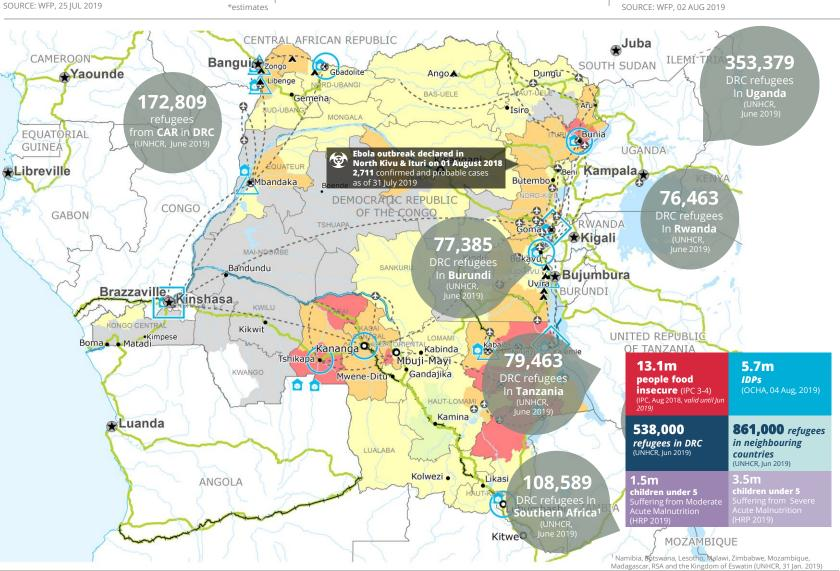


FUNDING DR Congo Interim Country Strategic Plan (ICSP)

> August 2019- January 2020 **Net funding requirements**

us\$162.1m

2019 LEVEL 3 RESPONSE REQUIREMENTS: US\$452.8m



National Capital

Intermediate Town

O Major Town

Small town

Road Supply Route

Railway Supply Route

Water Supply Route

International Boundary

Province boundary

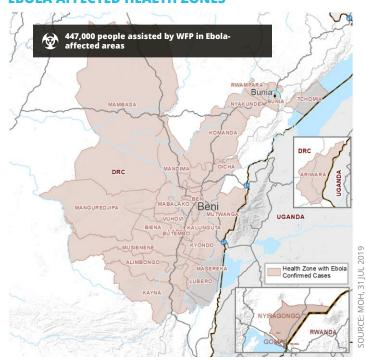
Surface Waterbody

River

Sources: WFP, UNGIWG, GAUL, GLCSC, OCHA,

The designations employed and the presentation of material in the map(s) do not imply the expression of any opinion on the part of WFP concerning the legal or constitutional status of any country, territory, city or sea, or concerning the delimitation of its frontiers or boundaries. © World Food Programme 2019

EBOLA AFFECTED HEALTH ZONES



WFP-LED AND SUPPORTED CLUSTERS

FOOD SECURITY AND LIVELIHOOD CLUSTER



112

↑ LOGISTICS CLUSTER



Number of Partners (June)

T UN HUMANITARIAN AIR SERVICES (UNHAS)





SOURCE: WFP, 25 JUL 2019

2A (=)

WFP LEVEL 3 EMERGENCY

SINCE 06 OCTOBER 2017

For more information, see the SITUATION REPORT and COUNTRY BRIEF

DR Congo Interim Country Strategic Plan

Produced by the WFP Operations Centre (OPSCEN) jointly with Country Office and Regional Bureau Johannesburg. This dashboard is based on best available information at the time of production. Future updates may vary as new information becomes available.