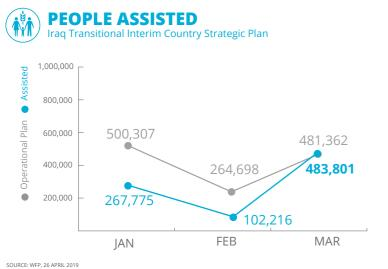
0

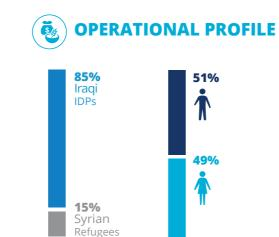
## SAVING LIVES **CHANGING** LIVES

1 Warehouse

Border Crossing Point

# Iraq





FEB



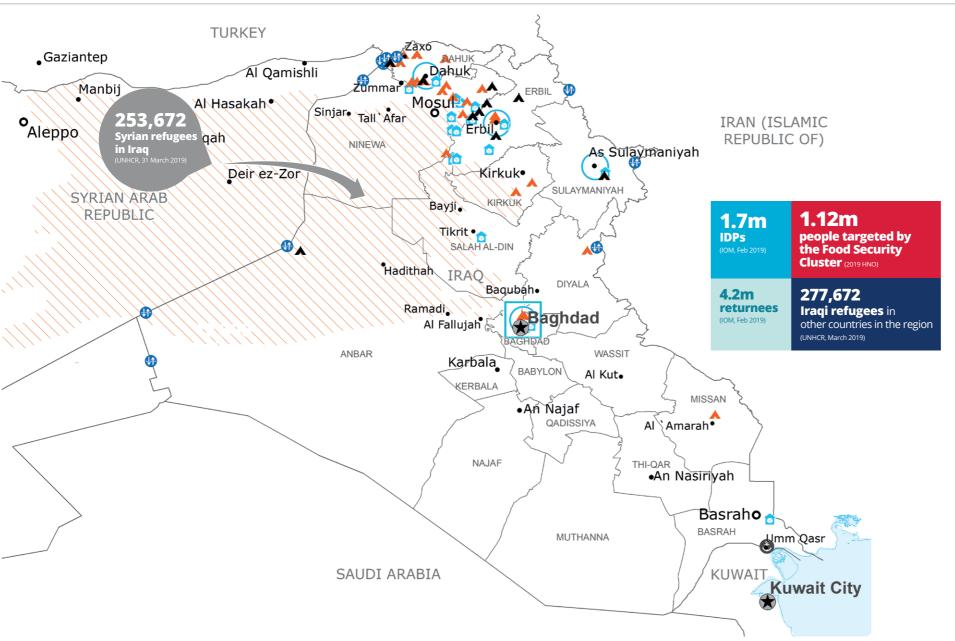
April - September 2019

us\$49.4m

**Net funding requirement\*** 

\* Does not include Strategic Outcome 5 of the T-ICSP (Provision of cluster services and common services)

SOURCE: WFP. 26 APRIL 2019



FEB

Country Office — Road Supply Route National Capital International Boundary Sub Office Waterway Supply Route Major Town Province Boundary Logistics Hub Planned ---- UNHAS Route Intermediate Town Restricted Access

Small Town

IDP Camp

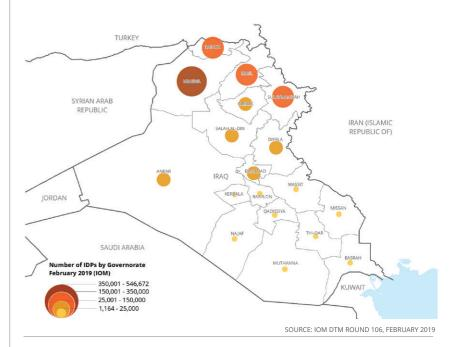
Refugee Camp

Sources; WFP, UNGIWG, GAUL, GLCSC, OCHA, UNHCR, IOM, INSO.

The designations employed and the presentation of material in the map(s) do not imply the expression of any opinion on the part of WFP concerning the legal or constitutional status of any country, territory, city or sea, or concerning the delimitation of its frontiers or boundaries.

© World Food Programme 2019.

## **IDPs BY LOCATION**



### **WFP-LED & SUPPORTED CLUSTERS**

Food Security Cluster

**Number of Partners** 





( ) Emergency Telecommunications Cluster

**Number of Organizations Supported** 





(2018)





Requirements:US\$0.9m

Received: US\$0m

\*The Rapid Response Mechanism Consortiur in Iraq is co-led by UNICEF and WFP.

SOURCE: OCHA FTS, 27 MARCH 2019

#### WFP LEVEL 2 EMERGENCY

SINCE 30 NOVEMBER 2017 (LEVEL 3 EMERGENCY SINCE JUNE 2014)



**Iraq Transitional Interim Country Strategic Plan** 

Produced by the WFP Operations Centre (OPSCEN) jointly with Country Office and Regional Bureau Cairo.

This dashboard is based on best available information at the time of production. Future updates may vary as new informatio becomes available.