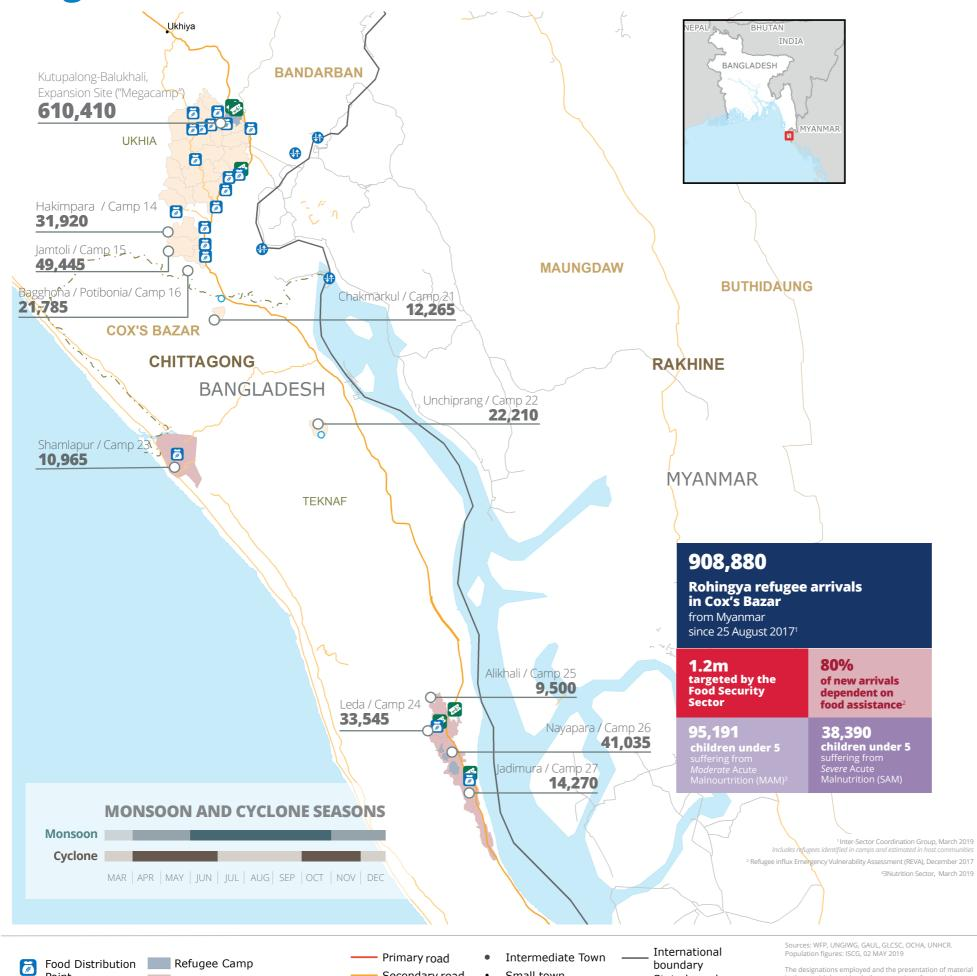
Point

WFP Voucher

Outlet

Bangladesh



Secondary road

Tertiary road

Track/Trail

Refugees in Host Communities

Spontaneous Site

Border Crossing

Point

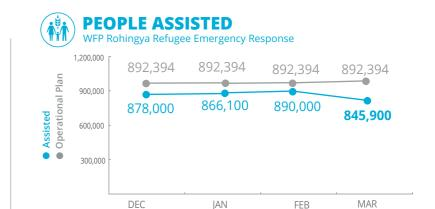
Small town

State boundary

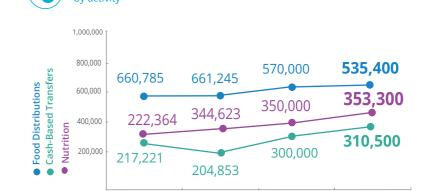
Township

Boundary

- · - Union Boundary



OPERATIONAL PROFILE



JAN

FUNDING

WFP Rohingya Refugee Emergency Response

DEC

March - August 2019 Net funding requirement* us\$86.3m

FEB

2019 LEVEL 2 RESPONSE: PHASE II (DECEMBER 2018- MAY 2019)

Allocated Contributions: US\$70m

*Only includes Level 3-specific components of the WFP Country Strategic Plan (CSP)

MAR

SOURCE: WFP, 12 APRIL 2019

2019 JOINT RESPONSE PLAN (JANUARY - DECEMBER 2019)

Received: US\$156.3m

SOURCE: OCHA FTS, 12 APRIL 2019

WFP-LED AND SUPPORTED SECTORS

Food Security Sector

Emergency Telecommunications Sector



Received: US\$0m Requirements:US\$1m



(a) Logistics Sector

Received: US\$1.93m equirements:US\$2.8m



Received: US\$0.4m Requirements: US\$48.1 m

SOURCES: OCHA FTS: CLUSTERS, 02 MAY 2019

WFP LEVEL 2 EMERGENCY



Ine designations employed and the presentation or materia in the map(s) do not imply the expression of any opinion on the part of WFP concerning the legal or constitutional status of any country, territory, city or sea, or concerning the delimitation of its frontiers or boundaries.

© World Food Programme 2019.

Bangladesh Country Strategic Plan (2017-2020)

Produced by the WFP Operations Centre (OPSCEN) jointly with Country Office and Regional Bureau Bangkok.
This dashboard is based on best available information at the time of production. Future updates may vary as new information