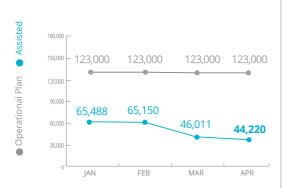
$\infty$ 

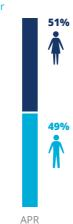
## SAVING LIVES LIVES

# Libya

# **PEOPLE ASSISTED**



**OPERATIONAL PROFILE** 



#### COOPERATING **PARTNERS**



- Ayady Al Khair Society (AKS)
- Kafaa Development Foundation

**FUNDING Emergency Operation 200925** 

May - October 2018

**uss4.7m** Net funding requirement\*

**Special Operation 201123** 

UN Humanitarian Air Service

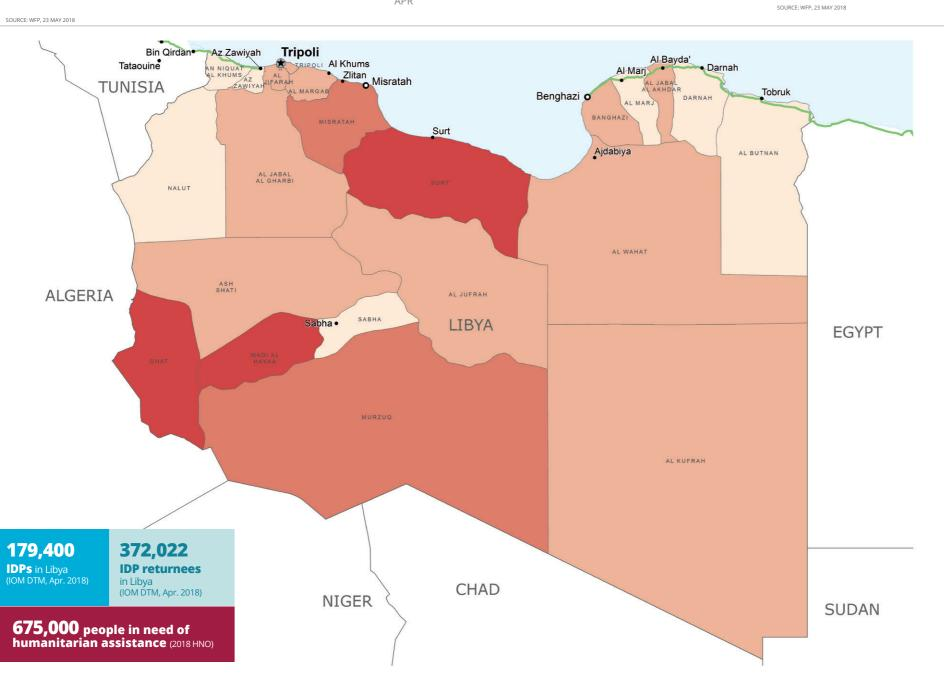
0%

2018 Requirement: USD3.1m \*Budget Revision ongoing

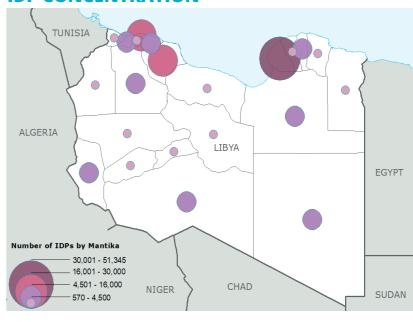
Received: USD0m

# **REMOTE COUNTRY OFFICE (TUNIS)**





#### **IDP CONCENTRATION**



179,400 IDPs

SOURCE: IOM DTM ROUND 19, APRIL 2018

#### WFP LED & CO-LED SECTORS

Food Security Sector

Number of Partners

Received: US\$0m

Requirements:US\$26.4m

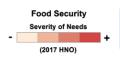
SOURCE: OCHA FTS, CLUSTERS 01 June 2018

### WFP LEVEL 2 EMERGENCY



**Regional Emergency Operation 200925** 

**CHANGING** 





Country Office 1 Warehouse

Port Closed

Road Open — International Boundary — Province Boundary

National Capital

Major Town

Intermediate Town

Small Town

The designations emplooyed and the presentation of material in the map(s) do not imply the expression of any opinion on the part of WFP concerning the legal or constitutional status of any country, territory, city or sea, or concerning the delimitation of its frontiers or boundaries.

© World Food Programme 2018.

Sources: WFP, UNGIWG, GAUL, GLCSC, OCHA, MSNA/HNO, IOM

Produced by the WFP Operations Centre (OPSCEN) jointly with Country Office and Regional Bureau Cairo. This dashboard is based on best available information at the time of production. Future updates may vary as new information becomes available