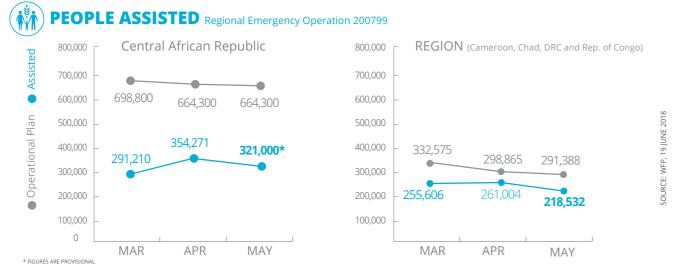
### SAVING LIVES **CHANGING** LIVES

April - August 2018

Minimal (Phase 1)

Crisis (Phase 3)

# **Central African Republic**



Sub Office

1 Warehouse

Refugee Camp

Emergency (Phase 4)

Waterway Supply Route

**UNHAS Connection** 

Border Crossing Point

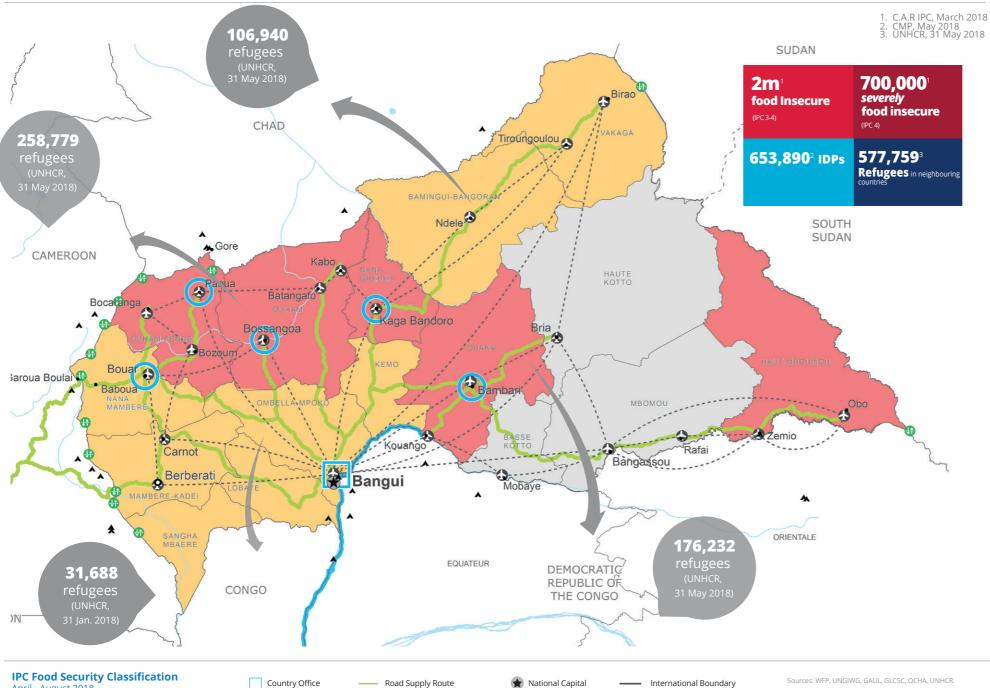
---- UNHAS Route

**FUNDING** C.A.R. Interim Country Strategic Plan (2018-2020)

July - December 2018

us\$92.9m Net funding requirement

2018 operations 43% funded



Major Town

Small Town

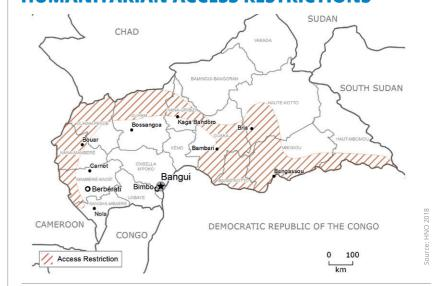
Intermediate Town

Province Boundary

Surface Waterbody

The designations emplooyed and the presentation of material in the map(s) do not imply the expression of any opinion on the part of WFP concerning the legal or constitutional status of any country, territory, city or sea, or concerning the delimitation of its frontiers or boundaries. © World Food Programme 2018.

#### **HUMANITARIAN ACCESS RESTRICTIONS**



#### WFP LED & SUPPORTED CLUSTERS

Food Security and Livelihoods Cluster

Received: US\$34.7m Requirements:US\$184.6m

Emergency Telecommunications Cluster

Number of Organizations Supported

Received: US\$0.15m Requirements:US\$1.5m

of the operation)

Logistics Cluster

**Number of Organizations Supported** 



## **UN Humanitarian Air Service (UNHAS)**



Sources: OCHA FTS, 25 JUNE 2018; WFP, 22 June 2018; Clusters, May 2018

## WFP LEVEL 2 EMERGENCY



C.A.R Interim Country Strategic Plan (2018-2020)