$\infty$ 

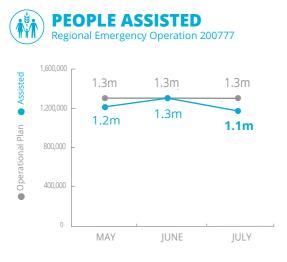
(CH) Classification

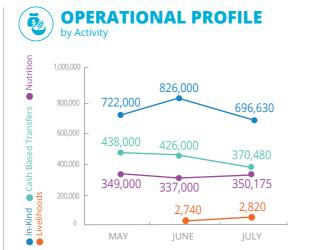
Stressed (Phase 2)

Crisis (Phase 3)

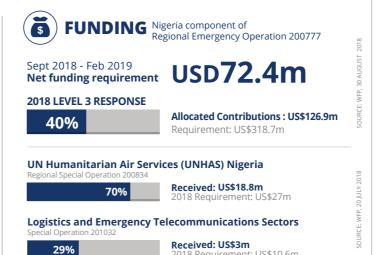
Famine (Phase 5)

## **Nigeria**

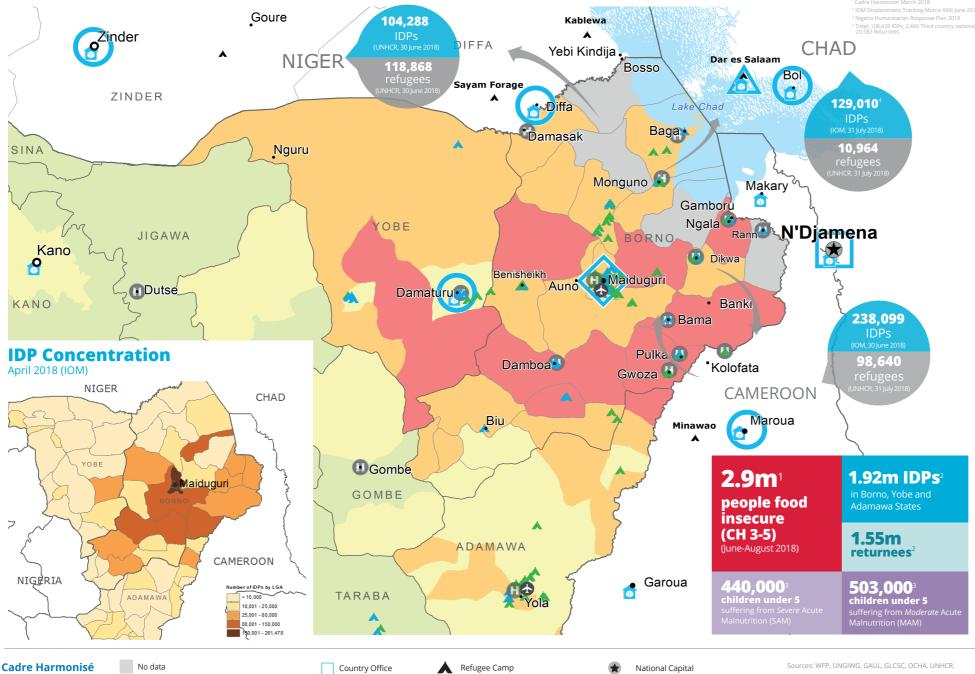




Note: Figures should not be added to avoid double-counting



2018 Requirement: US\$10.6m



IDP Camp

▲ IDP Collective Center

UNHAS Connection

Ad-Hoc Rotary-Wing Destination

Major Town

Intermediate Town

Region Boundary

International Boundary

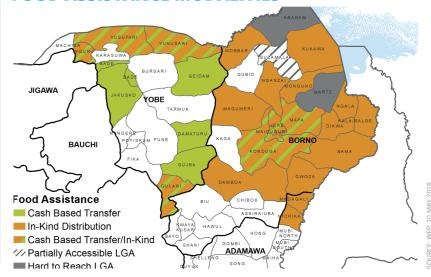
Area Office

Sub Office

Field Office

1 Warehouse

#### WFP OPERATIONAL PRESENCE AND **FOOD ASSISTANCE MODALITIES**



#### WFP LED & SUPPORTED SECTORS

( Food Security and Livelihoods Sector

**Number of Partners** 

eceived: US\$199.1m equirements:US\$435m

62 (February)

Number of Organizations Supported



Received: US\$1.6m Requirements:US\$5.5m

eceived: US\$4.3m

Requirements:US\$4.2m

Emergency Telecommunications Sector

**Number of Organizations Supported** 



# **WANTE** UN Humanitarian Air Service (UNHAS)



SOURCES: OCHA FTS, 20 JULY 2018; CLUSTERS 20 JULY 2018

### WFP LEVEL 3 EMERGENCY

For more information, see the SITUATION REPORT and COUNTRY BRIEF www.wfp.org/countries/nigeria



**Regional Emergency Operation 200777** 

http://documents.wfp.org/stellent/groups/public/documents/ep/WFP284303.pdf Produced by the WFP Operations Centre (OPSCEN) jointly with Country Office and Regional Bureau Dakar. This dashboard is based on best available information at the time of production. Future updates may vary as new information

Sources: WFP, UNGIWG, GAUL, GLCSC, OCHA, UNHCR.

The designations employed and the presentation of material in the map(s) do not imply the expression of any opinion on the part of WFP concerning the legal or constitutional status of any country, territory, city or sea, or concerning the delimitation of its frontiers or boundaries. © World Food Programme 2018.