COVID-19 Cases by

≤3,500

3,501 - 8,000

Governorate

8,001 - 15,000

15.001 - 25.000

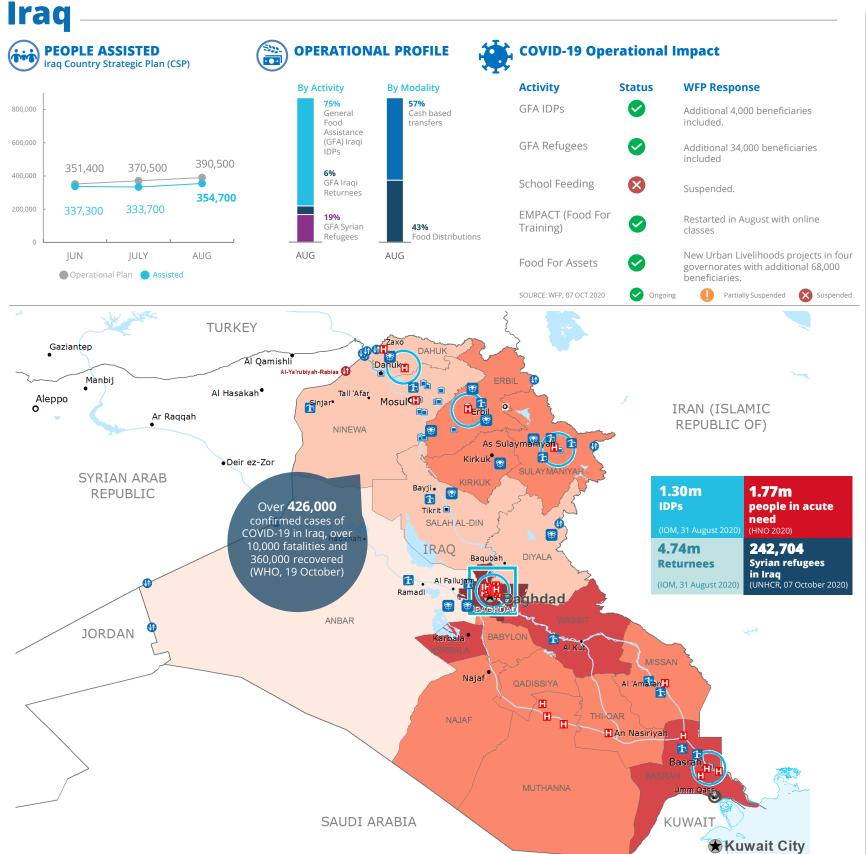
25,001 - 79,360

COVID-19 Hospitals

Activity 1 (food/cash

Activity 2 (livelihood)

EMPACT)



Sources: WFP, UNGIWG, GAUL, GLCSC, OCHA,

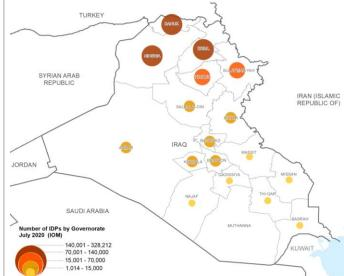
MSNA/HNO, IOM The designations employed and the presentation of material in the map(s) do not imply the expression of any opinion on the part of WFP concerning the legal or constitutional status of any country, territory, city or sea, or concerning the delimitation of its frontiers or boundaries.

© World Food Programme 2020.

Governorate Boundary

Surface Waterbody

IDPs BY LOCATION





October 2020 - March 2021 **Net funding requirements**

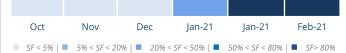
US\$28m

RESPONSE REQUIREMENTS: US\$178.8m

AVERAGE MONTHLY FUNDING REQUIREMENTS (6 Months -US\$)

8.08m

EXPECTED SHORTFALLS



WFP-LED AND SUPPORTED CLUSTERS





are Age =3 SITUATION REPORT and COUNTRY BRIEF

oduced by the WFP Operations Centre (OPSCEN) iointly with Country Office and Regional Bureau Cairo. This dashboard is based on best available information at the time of production. Future updates may vary as new information becomes available

Country Office

Area Office

Border Crossing Point

(Closed)