SAVING LIVES **CHANGING** LIVES

IPC Food Security Classification

Famine (Phase 5)

Minimal (Phase 1)

Crisis (Phase 3)

Country Office

Area Office

Sub Office

1 Warehouse

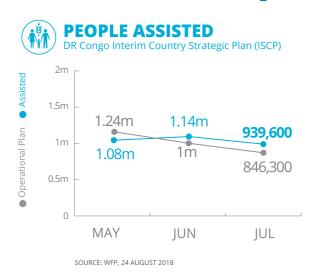
Refugee Camp

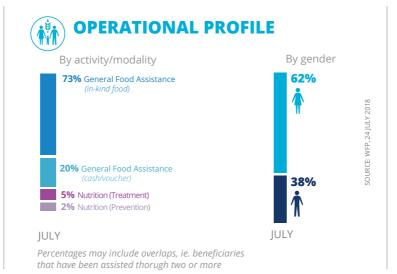
Road Supply Route

Waterway Supply Route

Railway Supply Route

Democratic Republic of Congo







September 2018 - February 2019

US\$233.6m Net funding requirement

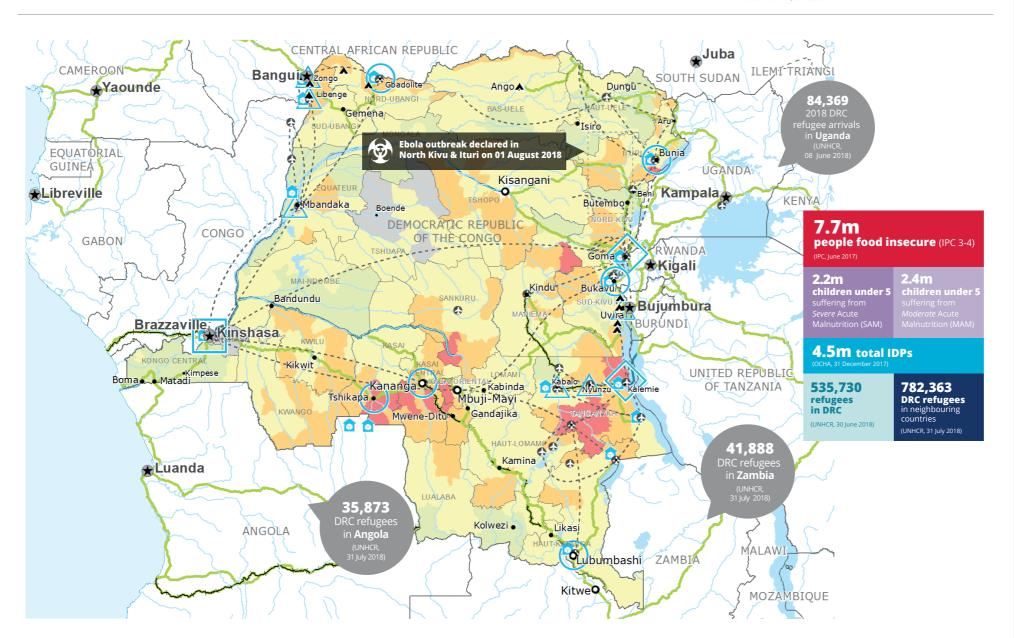
2018 LEVEL 3 RESPONSE*

42%

Received: US\$ 225.2m

Requirement: US\$ 542.6m

SOURCE: WFP. 30 AUGUST 2018



National Capital

Intermediate Town

Major Town

Small Town

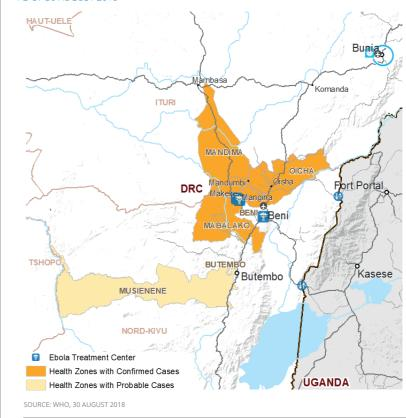
International Boundary

Surface Waterbody

Sources: WFP, UNGIWG, GAUL, GLCSC, OCHA, UNHCR, IPC.

The designations emplooyed and the presentation of material in the map(s) do not imply the expression of any opinion on the part of WFP concerning the legal or constitutional status of any country, territory, city or sea, or concerning the delimitation of its frontiers or boundaries.

EBOLA AFFECTED HEALTH ZONES



WFP LED & SUPPORTED CLUSTERS

Food Security and Livelihood Cluster

Received: US\$115.1m

Requirements:US\$580.1m

(Logistics Cluster

Number of Organizations Supported

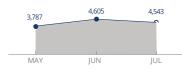


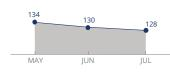
eceived: US\$2.8m

▼ UN Humanitarian Air Service (UNHAS)

Passengers Transported

Organizations Served





SOURCES: OCHA FTS, 31 AUGUST 2018; WFP, 24 AUGUST 2018; CLUSTERS, 31 AUGUST 2018

WFP LEVEL 3 EMERGENCY

SINCE 06 OCTOBER 2017 (LEVEL 2 EMERGENCY SINCE 12 DEC 2013)

For more information, see the SITUATION REPORT and COUNTRY BRIEF www.wfp.org/countries/congo-democratic-republic



Interim Country Strategic Plan (2018-2020)