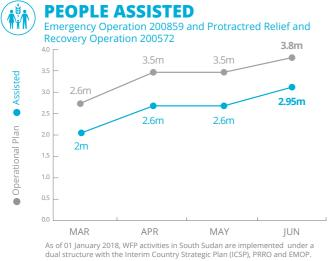
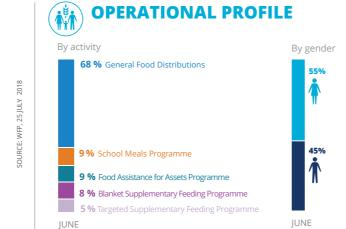
∞

SAVING LIVES **CHANGING** LIVES

Crisis (Phase 3)

South Sudan





Percentages of activities may include overlaps, ie. beneficiaries

that have been assisted with two or more different activities.



August 2018 - January 2019

usp351.3m Net funding requirement

2018 LEVEL 3 RESPONSE

44%

Allocated Contributions: USD 464.9m Requirement: USD 1058.2m



WFP-LED AND SUPPORTED CLUSTERS

HISTORICAL FOOD INSECURITY (IPC)



Received: USD304m

● Stressed ● Crisis ● Emergency ● Famine Lean Season (mid-Apr/mid-Aug)

Requirements:USD727.6m

Number of Organisations supported

(2017)

Number of Partners

64

(a) Logistics Cluster

Outbreak of conflict in December 2013

Received: USD24.7m Requirements:USD28.7m (June)

Nutrition Cluster

Received: USD 57m

Requirements:USD183.4m

Number of Partners

(April)

SOURCES: OCHA FTS, 25 JULY 2018; WFP, 25 JULY 2018

UN Humanitarian Air Service (UNHAS)





WFP LEVEL 3 EMERGENCY

SINCE 23 DECEMBER 2013

SOURCE: UNHAS, 25 JULY 2018

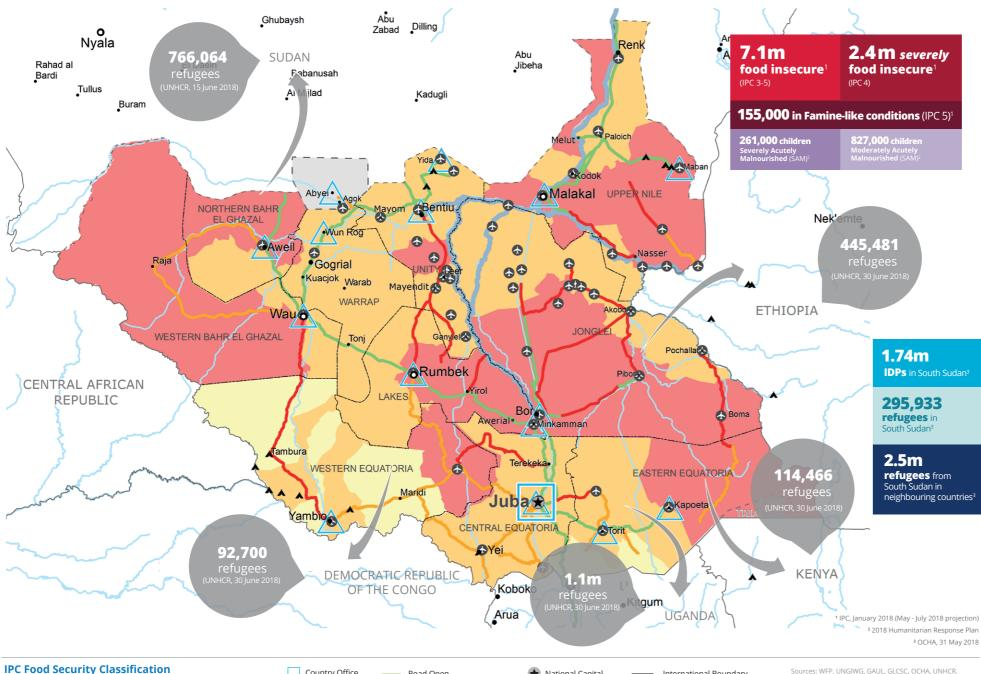
IASC LEVEL 3 EMERGENCY SINCE 1 JULY 2015

For more information, see the SITUATION REPORT and COUNTRY BRIEF www.wfp.org/countries/south-sudan



South Sudan Interim Country Strategic Plan http://documents.wfp.org/stellent/groups/public/documents/ep/WFP284303.pdf

Produced by the WFP Operations Centre (OPSCEN) jointly with Country Office and Regional Bureau Nairobi. This dashboard is based on best available information at the time of production. Future updates may vary as new information



IPC Food Security Classification Country Office — Road Open May - July 2018 Projection Sub Office Emergency (Phase 4) Field Office Closed Road Famine (Phase 5) Stressed (Phase 2) Refugee Camp UNHAS Connection

Road with Restricted Access

National Capital Major Town Intermediate Town

Small Town

 International Boundary ---- Undetermined Boundary - - - Abvei Region State Boundary

The designations employed and the presentation of materia in the map(s) do not imply the expression of any opinion on the part of WFP concerning the legal or constitutional status of any country, territory, city or sea, or concerning the delimitation of its frontiers or boundaries. © World Food Programme 2018.