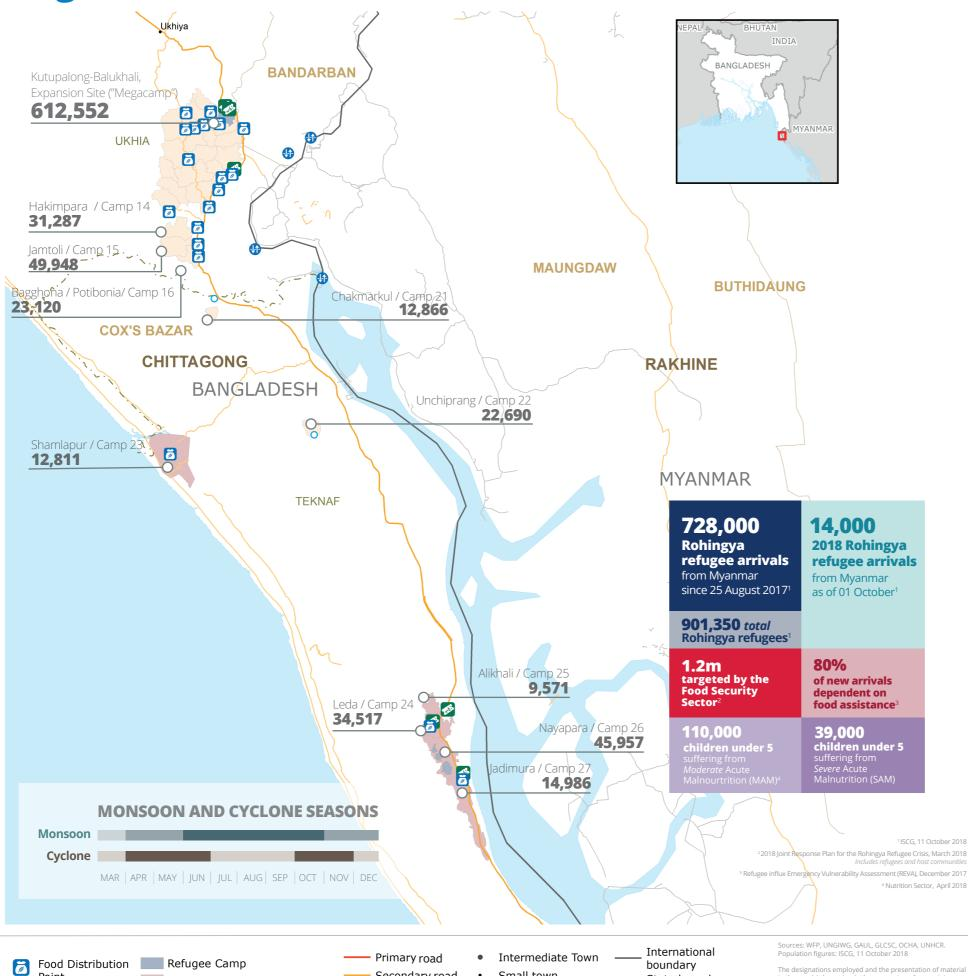
∞

Point

WFP Voucher

Outlet

Bangladesh



Secondary road

Tertiary road

Track/Trail

Refugees in Host Communities

Spontaneous Site

Border Crossing

Point

Small town

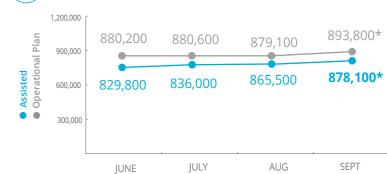
State boundary

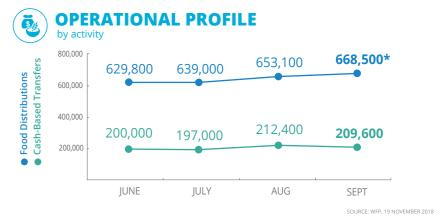
Township

Boundary

- · - Union Boundary









WFP Rohingya Refugee Emergency Response

November 2018 - April 2019 **Net funding requirement*** us\$22.2m

2018 LEVEL 3 RESPONSE: PHASE II (NOVEMBER 2018- APRIL 2019)

Allocated Contributions: US\$190.8m Requirement: US\$242.7m

*Only includes Level 3-specific components of the WFP Country Strategic Plan (CSP)

2018 JOINT RESPONSE PLAN (MARCH - DECEMBER 2018)

45%

Received: US\$426.3m

SOURCE: OCHA FTS, 19 NOVEMBER 2018

WFP-LED AND SUPPORTED SECTORS

Food Security Sector

() Emergency Telecommunications Sector



Received: US\$76.9m Requirements: US\$164m

Received: US\$0.8m Requirements:US\$1.2m







eceived: US\$19.6m Requirements: US\$56.7m

SOURCES: OCHA FTS: CLUSTERS, 19 NOVEMBER 2018

WFP LEVEL 3 EMERGENCY

SINCE 22 SEPTEMBER 2017

For more information, see the SITUATION REPORT and COUNTRY BRIEF www.wfp.org/countries/bangladesh



The designations employed and the presentation of materia Ine designations employed and the presentation or materia in the map(s) do not imply the expression of any opinion on the part of WFP concerning the legal or constitutional status of any country, territory, city or sea, or concerning the delimitation of its frontiers or boundaries.

© World Food Programme 2018.

2A Bangladesh Country Strategic Plan (2017-2020) https://docs.wfp.org/api/documents/WFP-0000072858/download/

Produced by the WFP Operations Centre (OPSCEN) jointly with Country Office and Regional Bureau Bangkok. This dashboard is based on best available information at the time of production. Future updates may vary as new information